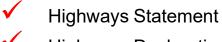
KENT COUNTY COUNCIL REGISTER OF DEPOSITS



KCC Reference number: 44/12



Highways Declaration

Date Deposit application received: 04/12/2012

Date on which any Highways Declaration expires: 21/10/2042

.....

Details of the land:

Districts	Canterbury
Parishes	Hoath
Address & postcode of buildings on land parcels	 Land to the north-west of Old Tree Road, Hoath, Kent, CT3 4LE. Land lying to the south of Maypole Road, Hoath, Kent, CT3 4LL. Land off Marley Lane, Hoath, Kent, CT3 4JY. Land at Hoath Court, Church Road, Hoath, Kent, CT3 4JT. Land lying to the south of Church Road, Hoath, Kent, CT3 4JT.
Nearest town/city	Hoath
OS 6-figure grid reference	TR 204 643

KCC Contact: Definitive Map Officer

Tel: 03000 41 71 71

Email: prow@kent.gov.uk

PART A: Information relating to the applicant and land to which the application relates (all applicants must complete this Part) 1. Name of appropriate authority to which the application is addressed: KENT COUNTY COUNCIL 2. Name and full address (including postcode) of applicant: MICHAEL FULLER PETER HOATH COURT CHURCH PD HOATH CT3 4JT CANTERBURY KENT 3. Status of applicant (tick relevant box or boxes): I am (a) \checkmark the owner of the land(s) described in paragraph 4. (b) i making this application and the statements/declarations it contains on behalf of PETER, JANE & JAMES [insert name of owner] who is the owner of the FULLER land(s) described in paragraph 4 and in my capacity as [insert details] PARTNER 4. Insert description of the land(s) to which the application relates (including full address and postcode): 1. Land to north-west of Old Tree, Hoath, Kent CT3 4LE 2 Land lying to the south of Maypole Rd, Hoath, Kent CT3 411 3 Land off marley Lane, Hoath Kent. CT3 4JY 4. Land at Hoath Court, Church Rd, Hoath, Kent CT3 4JT 5. Land lying to the south of Church Rd, Hoath, Kent CT3 4JT 5. Ordnance Survey six-figure grid reference(s) of a point within the area of land(s) to which the application relates (if known): 203641 6. This deposit comprises the following statement(s) and/or declarations (tick all that apply): Part B (Highways Statement) Part C (Highways Declaration) Part D (Landowner Statement)

PART C: Declaration under section 31(6) of the Highways Act 1980

are 1. [I,PETER, JANET JAMES [insert name of ownor] am/is] the owner of the FULLER land described in paragraph 4 of Part A of this form and shown edged in ...RED [insert colouring] on the map [accompanying this declaration/lodged with ...KENT COUNTY [insert colouring] Council on .4.DECEMBER 2012 [insert day, month, year]].

(delete wording in square brackets as appropriate and/or insert information as required)

[the ways shown ...NONE [insert colouring]] on that map [and on the map accompanying this declaration] had been dedicated as byways open to all traffic] [the ways shown ...NONE [insert colouring]] on that map [and on the map accompanying this declaration] had been dedicated as restricted byways] [the ways shown ...NONE [insert colouring]] on that map [and on the map accompanying this declaration] had been dedicated as bridleways] [the ways shown ...NONE [insert colouring]] on that map [and on the map accompanying this declaration] had been dedicated as bridleways] [the ways shown ...P.N.K. [insert colouring]] on that map [and on the map accompanying this declaration] had been dedicated as footpaths] [no [other] ways had been dedicated as highways over [my/PETER, JANE TAMES FULLERS [insert name of owner's]] property].

(delete wording in square brackets as appropriate and/or insert information as required)

title PETER MICHAEL FULLER[[insert name]] deposited with

(delete if not applicable and delete wording in square brackets as appropriate and/or insert information as required)

intention of dedicating any more public rights of way over [my/the] property.

(delete wording in square brackets as appropriate and/or insert information as required)

PART D: Statement under section 15A(1) of the Commons Act 2006

(delete wording in square brackets as appropriate and/or insert information as required)

PART E: Additional information relevant to the application

(insert any additional information relevant to the application) We enclose a new map. The only alteration is the removal of part of plot 3, now known as Marley fields.

PART F: Statement of Truth (all applicants must complete this Part)

WARNING: If you dishonestly enter information or make a statement that you know is, or might be, untrue or misleading, and intend by doing so to make a gain for yourself or another person, or to cause loss or the risk of loss to another person, you may commit the offence of fraud under section 1 of the Fraud Act 2006, the maximum penalty for which is 10 years' imprisonment or an unlimited fine, or both.

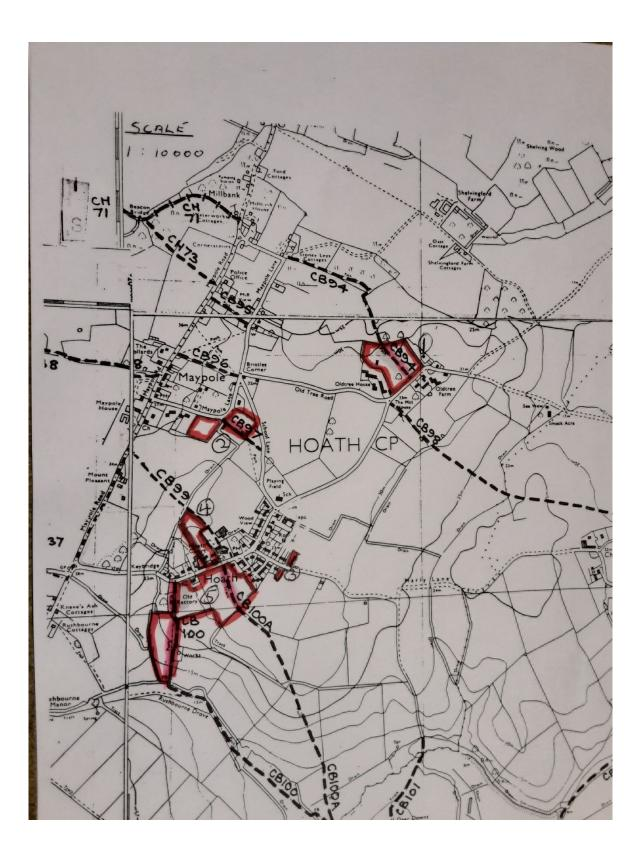
I BELIEVE THAT THE FACTS AND MATTERS CONTAINED IN THIS FORM ARE TRUE

Signature for the person making the statement of truth):

Print full name: PETER MKHAEL FULLER.

Date: 21/10/22

You should keep a copy of the completed form



MUHAEL

Laut-

STATUTORY DECLARATION SECTION 31(6), Highways Act 1980

I PETER MFULLER [landowner] do solemnly and sincerely declare as follows:

I am and have been since $\underline{191}$ $\underline{5}$ $\underline{1989}$ [day/month/year] the owner of the land known as $\underline{16ATH}$ $\underline{16ATH}$ [name of farm etc] more particularly delineated on the plan accompanying this declaration and theron edged in red.

On the <u>or</u> [day] day of the <u>JAW</u> [month] <u>2013</u> [year] I (or my predecessor in title <u>IFTER FULER</u> [name]*) deposited with Kent County Council, being the appropriate Council, a statement accompanied by a plan delineating my property by red edging which stated;

The ways coloured <u><u><u>Gwk</u></u> [colour] on the said plan had been dedicated as Footpaths.*</u>

The ways coloured <u>row</u> [colour] on the said plan had been dedicated as Bridleways.*

The ways coloured <u><u>wowc</u> [colour] on the said plan had been dedicated as Restricted Byway.</u>

The ways coloured ______ [colour] on the said plan had been dedicated as Byway Open to All Traffic (BOAT).*

No additional ways have been dedicated overland, edged red on the plan accompanying this declaration since the statement dated $\frac{L_{\mu}}{I_{\mu}}$ $\frac{L_{\mu}}{I_{\mu}}$ [day / month / year] referred to above other than those [Footpaths, Bidleways, Byways Open to All Traffic, Restricted Byways*] marked in the appropriate colour on the plan accompanying this declaration and at the present time I have no intention of dedicating any more rights of way over my property.

* Delete as applicable

I make this solemn declaration on the $\frac{177}{2013}$ day of the $\frac{12013}{2013}$ [day / month / year] conscientiously believing it to be true by virtue of the Statutory Declaration Act 1835.

Declared at [address] Rurer Harse, Starr Street Carterbury Kert CTI ZNZ Before me (Commission/ER FOR OATHS)

Countryside Access Service, Customer and Communities, Kent County Council, Invicta House, County Hall, Maidstone, Kent ME14 1XX.

7

[Commissioner for Oaths or Justice of the Peace or Solicitor]

Countryside Access Service, Customer and Communities, Kent County Council, Invicta House, County Hall, Maidstone, Kent ME14 1XX.

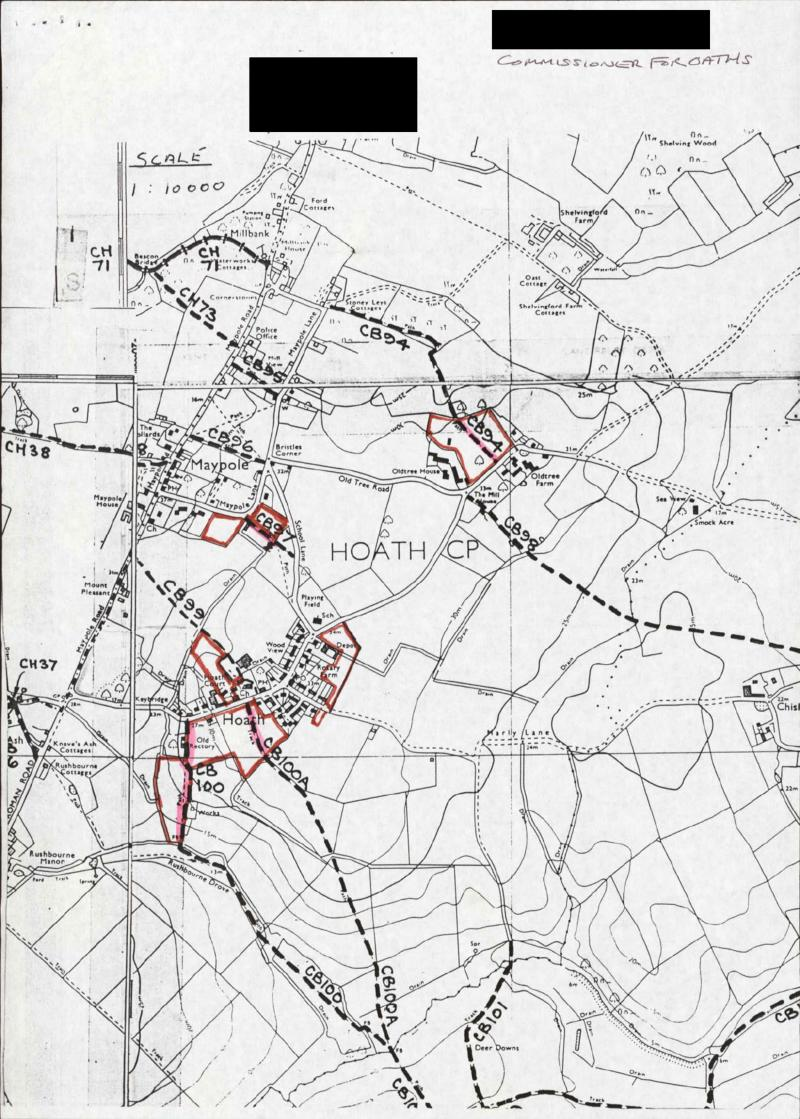
8

1

Setting C. L.C.T.

Nowa

. .



Please send this statement and your accompanying plan (which should also be signed by you) to Countryside Access Service, Customer & Communities, Kent County Council, Invicta House, County Hall, Maidstone, Kent ME14 1XX.

DEPOSIT OF STATEMENT AND PLAN SECTION 31(6), HIGHWAYS ACT 1980

I am and have been since <u>191</u> <u>June 1989</u> [day/month/year] the owner of the land known as <u>HOATH COURT FARM</u> [name of farm etc] more particularly delineated on the plan accompanying this declaration and thereon edged in red.

The ways coloured RNK [colour] on the said plan have been dedicated as footpaths.*

The ways coloured <u>NoNE</u> [colour] on the said plan have been dedicated as bridleways.*

The ways coloured <u>Now</u> [colour] on the said plan have been dedicated as Restricted Byways.*

The ways coloured <u>row</u> [colour] on the said plan have been dedicated as Byways Open to All Traffic or BOAT (highways with vehicular status).*

No other ways over the land have been dedicated as highways.

The deposit shall comprise this statement and accompanying plan.

*Delete as applicable

Signed (landowner)	<u></u>
Name (of landowner)	Hauser (HURCH RI) HOATH
Address HOATH COURT FARM	HOUSE CHURCH RD HOATH ENT. CT3 45T.
Date , / /	
Date 4/12/12	
Signed (witness)	
Name (of witness)	
	HATH, CAUTERBURY OF3
Address	
Date 4/12/12	

Please note that we shall require a sworn Statutory Declaration immediately following acknowledgement of your deposit

Countryside Access Service, Customer and Communities, Kent County Council, Invicta House, County Hall, Maidstone, Kent ME14 1XX. SHEET TR 26 SW

