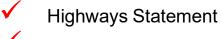
# KENT COUNTY COUNCIL REGISTER OF DEPOSITS



KCC Reference number: 32/20



Landowner Statement

Date Deposit application received: 01/12/2020

Date on which any Highways Declaration expires: 01/12/2040

.....

# Details of the land:

Districts	Maidstone; Tunbridge Wells
Parishes	Collier Street, Staplehurst; Goudhurst
Address & postcode of buildings on land parcels	Map 1 - Land at Broad Oak Farm, Goudhurst, Kent, TN17 2NJ with road frontage on Jarvis Lane and Round Green Lane; land on the east side of Jarvis Lane, Goudhurst, Kent, TN17 1LS with road frontage on Jarvis Lane and Round Green Lane. Map 2 - Land on the north-west side of Pinnock Lane, Staplehurst, Kent, TN12 0HE with road frontage on Pinnock Lane and Five Oak Lane; Brattle Farm, Five Oak Lane, Staplehurst, Kent, TN12 0HE with road frontage on Five Oak Lane; land on the north-west side of Pinnock Lane, Staplehurst, Kent, TN12 0HE with no road frontage.

	Map 3 - Land at Collier Street, Maidstone, Kent, TN12 9RL with road frontage on the B2162 and Green Lane; land at Collier Street, Maidstone, Kent, TN12 9RL with no road frontage.
Nearest town/city	Collier Street; Staplehurst; Goudhurst
OS 6-figure grid reference	TQ 717 463; TQ 775 425; TQ 750 397

KCC Contact: Definitive Map Officer

Tel: 03000 41 71 71

Email: prow@kent.gov.uk

#### Form CA17

# Notice of landowner deposit statement under section 31(6) of the Highways Act 1980 and/or section 15A(1) of the Commons Act 2006

#### The Kent County Council

An application to deposit a map and statement and deposit a statement under section 15A(1) of the Commons Act 2006 has been made in relation to the land described below and shown edged red on the accompanying map, reference **32/20**. Deposit applications enable a landowner to protect their land against the establishment of any/further public rights of way and/or registration of the land as a village green.

## PLEASE NOTE:

This deposit does not affect existing recorded public rights of way but may affect any unrecorded rights over the land described below. Deposits made under section 31(6) of the Highways Act 1980 may prevent deemed dedication of public rights of way over such land under section 31(1) of that Act. Deposits made under section 15A(1) of the Commons Act 2006 may affect the ability to register such land as a town or village green under section 15 of that Act. Please see guidance at:

http://www.defra.gov.uk/rural/protected/greens/ for further information. There is no means of objection to this statement.

#### Description of the land:

Map 1 - Land at Broad Oak Farm, Goudhurst, Kent, TN17 2NJ with road frontage on Jarvis Lane and Round Green Lane; land on the east side of Jarvis Lane, Goudhurst, Kent, TN17 1LS with road frontage on Jarvis Lane and Round Green Lane.

Map 2 - Land on the north-west side of Pinnock Lane, Staplehurst, Kent, TN12 0HE with road frontage on Pinnock Lane and Five Oak Lane; Brattle Farm, Five Oak Lane, Staplehurst, Kent, TN12 0HE with road frontage on Five Oak Lane; land on the north-west side of Pinnock Lane, Staplehurst, Kent, TN12 0HE with no road frontage.

Map 3 - Land at Collier Street, Maidstone, Kent, TN12 9RL with road frontage on the B2162 and Green Lane; land at Collier Street, Maidstone, Kent, TN12 9RL with no road frontage.

*Name of the Parish, Ward or District in which the land is situated:* Collier Street, Staplehurst - Maidstone; Goudhurst - Tunbridge Wells

The deposit was submitted by Colin Hall (BTF Partnership) for Anita, William and Penelope Thompson and was received by this authority on 01/12/2020.

The authority maintains a register of maps, statements and declarations deposited under section 31(6) of the Highways Act 1980 and section 15B of the Commons Act 2006.

This register can be accessed online at: <u>http://www.kent.gov.uk/waste-planning-and-land/public-rights-of-way/landowner-protection</u> or can be inspected free of charge at the address below at the times indicated below:

PROW & Access Service, Invicta House – County Hall, Maidstone, Kent, ME14 1XX Monday-Friday between the hours of 10.00am-4.00pm. For further information on this subject or to make an appointment to view the register in the office, please contact **Mrs Maria McLauchlan on 03000 413420**.

Signed on behalf of The Kent County Council:

Graham fly



*Name and Position of Signatory*: Graham Rusling, PROW & Access Service Manager

Date: 10 December 2020

This notice may be removed after 10 February 2021

# Form CA16

## Application Form for deposits under section 31(6) of the Highways Act 1980 and section 15A(1) of the Commons Act 2006

Please read the following guidance carefully before completing this form

1. Guidance relating to completion of this form is available from <u>http://www.defra.gov.uk/rural/protected/greens/</u>.

Please refer to these separate notes when completing this form.

2. Parts A and F must be completed in all cases.

3. The form must be signed and dated by, or by a duly authorised representative of, every owner of land to which the application relates who is an individual, and by the secretary or some other duly authorised officer of every owner of land to which the application relates which is a body corporate or an unincorporated association.

4. In the case of land in joint ownership all the joint owners must complete paragraphs 2 and 3 of Part A and complete and sign the application in Part F, unless a duly authorised representative completes and signs the form on behalf of all of the owners of the land. Paragraph 3 should be completed in full to clearly explain the capacity of each applicant e.g. trustee, landowner's managing agent, executor.

5. 'Owner' is defined in section 61(3) of the Commons Act 2006 and section 31(7) of the Highways Act 1980 and means, broadly, a legal owner of the freehold interest in the land. 6. Where the application relates to more than one parcel of land, a description of each parcel should be included in Paragraph 4 of Part A and the remainder of the form should be completed to clearly identify which statement and/or declaration relates to which parcel of land. This may require the insertion of additional wording. See separate notes for further guidance. Multiple parcels of land should be clearly identified by coloured edging on any accompanying map.

7. Where a statement or declaration requires reference to colouring shown on an accompanying map or previously lodged map, the colouring must be clearly specified and must match that shown on the relevant map. For example, if a footpath is specified in a Part C declaration as shown coloured brown, the accompanying map or previously deposited map referred to must reflect that colouring.

8. An application must be accompanied by an ordnance map, or (in respect of declarations under Part C or statements under Part D of this form) refer to a map previously deposited in accordance with the Commons (Registration of Town or Village Greens) and Dedicated Highways (Landowner Statements and Declaration) (England) Regulations 2013 or (if deposited before 1<sup>st</sup> October 2013) in accordance with section 31(6) of the Highways Act 1980. Any accompanying map must be an ordnance map at a scale of not less than 1:10,560 showing the boundary of the land to which the application relates in coloured edging.

9. An application must be accompanied by the requisite fee – please ask the appropriate authority for details.

10. 'Appropriate authority' means (a) in relation to a map or statement deposited or declaration lodged under section 31(6) of that Act, an appropriate council (as defined in section 31(7) of the Highways Act 1980); and (b) in relation to a statement and map deposited under section 15A(1) of the 2006 Act, a commons registration authority (defined in section 4 of the Commons Act 2006 and section 2 of the Commons Registration Act 1965). In practice, the appropriate council and commons registration authority will usually be the same body.

### PART A: Information relating to the applicant and land to which the application relates (all applicants must complete this Part)

1. Name of appropriate authority to which the application is addressed:

Kent County Council

2. Name and full address (including postcode) of applicant:

Colin Hall BTF Partnership 82 High Street Heathfield East Sussex TN21 8JD

3. Status of applicant (tick relevant box or boxes):

l am

(a) the owner of the land(s) described in paragraph 4.

(b) 
making this application and the statements it contains on behalf of

Anita Lee Thompson, William John Thompson and Penelope Judith Thompson who

are the owners of the lands described in paragraph 4 and in my capacity as the landowner's agent.

4. Insert description of the land(s) to which the application relates (including full address and postcode):

All that land edged in red on the maps accompanying this Statement and described as follows:

Map 1

Land at Broad Oak Farm, Goudhurst, Kent, TN17 2NJ. Being approximately 183.02 acres (74.06 ha) with road frontage on Round Green Lane and Horden Road. Part registered with title number K722013.

Land on the East Side of Jarvis Lane, Goudhurst, Kent, TN17 1LS. Being approximately 32.92 acres (13.32 ha) with road frontage on Jarvis Lane and Round Green Lane. Title number K755315.

Map 2

Land on the North West Side of Pinnock Lane, Staplehurst, Kent, TN12 0HE. Being approximately 19.56 acres (7.92 ha) with road frontage on Pinnock Lane and Five Oak Lane. Title number K67790.

Brattle Farm, Five Oak Lane, Staplehurst, Tonbridge, TN12 0HE. Being approximately 80.76 acres (32.68 ha) with road frontage on Five Oak Lane. Title number K265456.

Land on the North West Side of Pinnock Lane, Staplehurst, Kent, TN12 0HE. Being approximately 3.80 acres (1.54 ha) with no road frontage. Title number K117636.

Мар 3

Land at Collier Street, Maidstone, Kent, TN12 9RL. Being approximately 123.33 acres (49.91 ha) with road frontage on the B2162 and Green Lane. Title number TT11010.

Land at Collier Street, Maidstone, Kent, TN12 9RL. Being approximately 5.17 acres (2.09 ha) with road frontage on the B2162. Title number K889496.

5. Ordnance Survey six-figure grid reference(s) of a point within the area of land(s) to which the application relates (if known):

Map 1

Land at Broad Oak Farm: TQ752396 Land North of Horden Road, Goudhurst, Kent, TN17 2NJ: TQ744391

Map 2

Land on the North of Five Oak Land and Pinnock Lane, Staplehurst, Kent TN12 0HE: TQ779423, TQ775424 and TQ777425

Мар 3

Land west of B2162, Collier Street, Kent, TN12 9RR; Land north of Green Lane and west of Haviker Street, Collier Street, Kent, TN12 9RS; Land to the north of Green lane and east of Haviker Street, Collier Street, Kent, TN12 9RB

6. This deposit comprises the following statement(s) and/or declarations *(delete Parts B, C, or D where not applicable)*:

## PART B: Statement under section 31(6) of the Highways Act 1980

Anita Lee Thompson, William John Thompson and Penelope Judith Thompson are the owners of the land described in paragraph 4 of Part A of this form and shown edged red on the maps accompanying this statement.

Ways shown in purple on the accompanying maps are public footpaths.

No other ways over the land shown edged red on the accompanying maps have been dedicated as highways.

## PART C: Declaration under section 31(6) of the Highways Act 1980

N/A

## PART D: Statement under section 15A(1) of the Commons Act 2006

Anita Lee Thompson, William John Thompson and Penelope Judith Thompson are the owners of the land described in paragraph 4 of Part A of this form and shown coloured edged in red on the map accompanying this statement.

Anita Lee Thompson, William John Thompson and Penelope Judith Thompson as owners wish to bring to an end any period during which persons may have indulged as of right in lawful sports and pastimes on the whole or any part of the land shown edged in red on the accompanying map.

# PART E: Additional information relevant to the application

(insert any additional information relevant to the application)

### PART F: Statement of Truth (all applicants must complete this Part)

WARNING: If you dishonestly enter information or make a statement that you know is, or might be, untrue or misleading, and intend by doing so to make a gain for yourself or another person, or to cause loss or the risk of loss to another person, you may commit the offence of fraud under section 1 of the Fraud Act 2006, the maximum penalty for which is 10 years' imprisonment or an unlimited fine, or both.

I BELIEVE THAT THE FACTS AND MATTERS CONTAINED IN THIS FORM ARE TRUE

Signature (of the person making the statement of truth):

Print full name: COLIN HALL BTF PARTNERSHIP

Date: 18 September 2020

You should keep a copy of the completed form

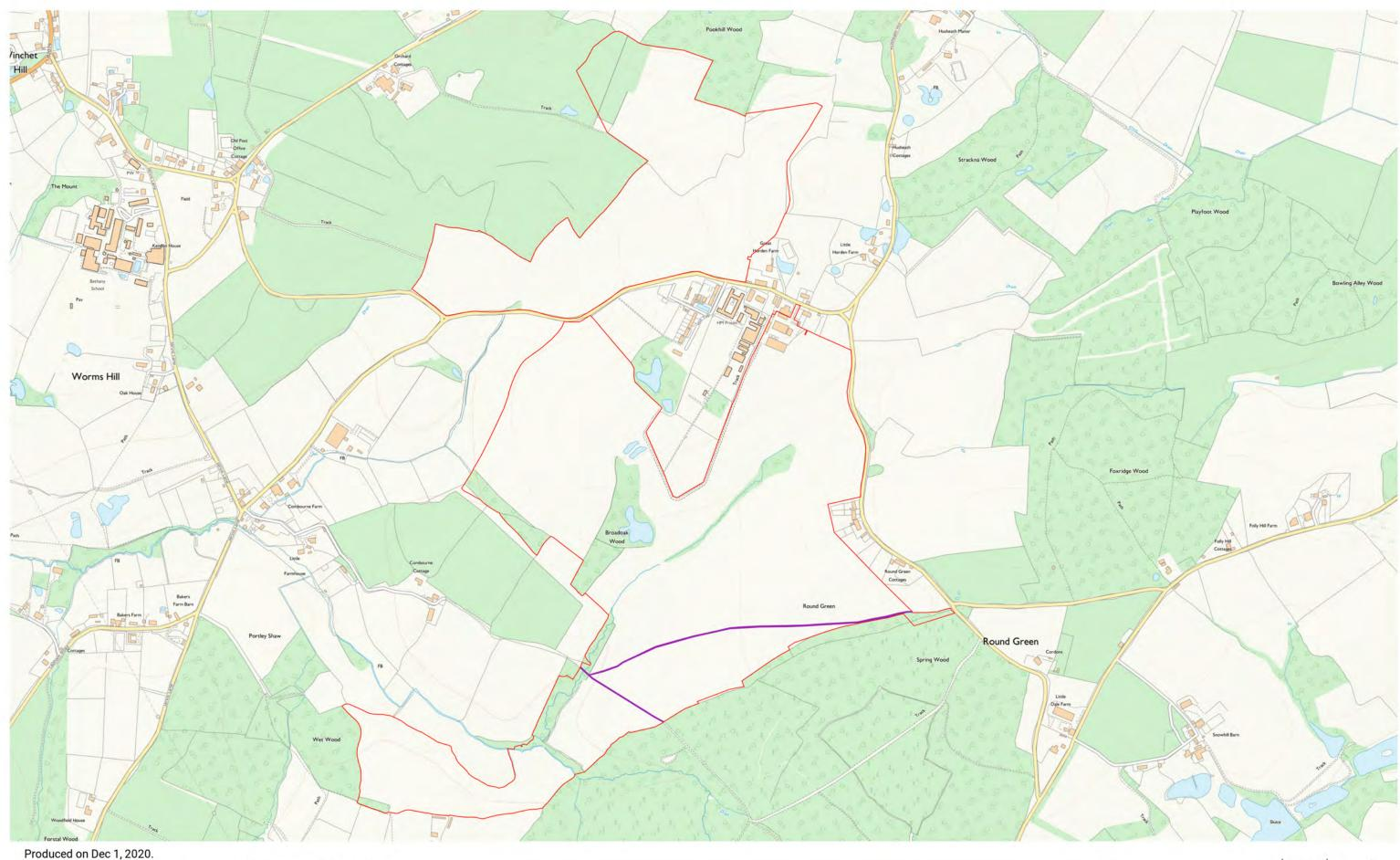
## Data Protection Act 1998 - Fair Processing Notice

The purpose of this Fair Processing Notice is to inform you of the use that will be made of your personal data, as required by the Data Protection Act 1998.

The appropriate authority (see explanation of definition in above guidance notes) in England is the data controller in respect of any personal data that you provide when you complete this form.

The information that you provide will be used by the appropriate authority in its duties to process applications to deposit statements, maps and declarations under section 31(6) the Highways Act 1980 and statements under section 15A(1) of the Commons Act 2006. The information you provide will also be used by the appropriate authority in its duty to update the registers in which details of such deposits are recorded under the Dedicated Highways (Registers under Section 31A of the Highways Act 1980) (England) Regulations 2007 and the Commons (Registration of Town or Village Greens) and Dedicated Highways (Landowner Statements and Declarations) England) Regulations 2013.

The appropriate authority is required by the legislation above to maintain a register which holds information provided in this form, which can be inspected online or in person by members of the public on request. It may also be required to release information, including personal data and commercial information, on request under the Environmental Information Regulations 2004 or the Freedom of Information Act 2000. However, the appropriate authority will not permit any unwarranted breach of confidentiality nor will they act in contravention of their obligations under the Data Protection Act 1998.



Produced on Dec 1, 2020. © Crown copyright and database right 2020 (licence number 100059532). Reproduction in whole or in part is prohibited without the prior permission of Ordnance Survey.

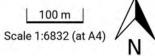


100 m Scale 1:7805 (at A3)

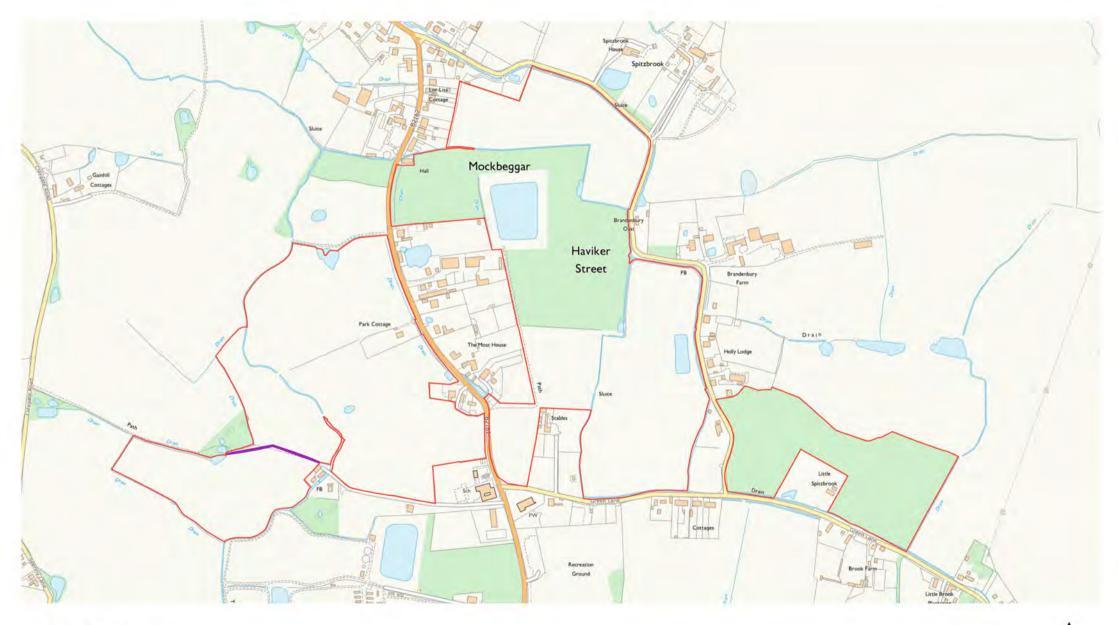




Produced on Dec 1, 2020. © Crown copyright and database right 2020 (licence number 100059532). Reproduction in whole or in part is prohibited without the prior permission of Ordnance Survey.







Produced on Dec 1, 2020. © Crown copyright and database right 2020 (licence number 100059532). Reproduction in whole or in part is prohibited without the prior permission of Ordnance Survey.

