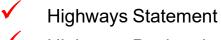
KENT COUNTY COUNCIL REGISTER OF DEPOSITS



KCC Reference number: 13/23



Highways Declaration

Date Deposit application received: 03/07/2023

Date on which any Highways Declaration expires: 17/07/2043

.....

Details of the land:

Districts	Tunbridge Wells
Parishes	Hawkhurst, Sandhurst
Address & postcode of buildings on land parcels	Land at Conghurst Farm, Conghurst Lane, Hawkhurst, Cranbrook, Kent, TN18 4RW; land to the west of Conghurst Lane, Hawkhurst, Cranbrook, Kent, TN18 4RW; land to the west of Conghurst Lane and north of Stream Lane, Hawkhurst, Cranbrook, Kent, TN18 4RJ
Nearest town/city	Hawkhurst
OS 6-figure grid reference	TQ 760 305

KCC Contact: Definitive Map Officer Tel: 03000 41 71 71 Email: prow@kent.gov.uk

SCHEDULE 1

Application Form

Form CA16

Application Form for deposits under section 31(6) of the Highways Act 1980 and section 15A(1) of the Commons Act 2006

PART A: Information relating to the applicant and land to which the application relates (all applicants must complete this Part)

1. Name of appropriate authority to which the application is addressed:

Kent County Council

2. Name and full address (including postcode) of applicant:

Mrs Mandy Ashdown of CLM Ltd, Sackville House, Sackville Lane, Hartfield, East Sussex, TN7 4AW acting as agent on behalf of the landowner Richard Jesse Piper of Conghurst Farm, Conghurst Lane, Hawkhurst, Cranbrook, Kent, TN18 4RW

3. Status of applicant (tick relevant box or boxes):

l am

(a) the owner of the land(s) described in paragraph 4.

(b) X-making this application and the statements/declarations it contains on behalf of Richard

Jesse Piper of Conghurst Farm, Conghurst Lane, Hawkhurst, Cranbrook, Kent, TN18 4RW who is the owner of the land described in paragraph 4 and in my capacity as land agent.

4. Insert description of the land(s) to which the application relates (including full address and postcode):

The land as shown edged red on the attached plan and known as A – land at Conghurst Farm, Conghurst Lane, Hawkhurst, Cranbrook, Kent, TN18 4RW, B – land to West of Conghurst Lane, Hawkhurst, Cranbrook, Kent, TN18 4RW, and C – land to the West of Conghurst Lane and North of Stream Lane, Hawkhurst, Cranbrook, Kent, TN18 4RJ

5. Ordnance Survey six-figure grid reference(s) of a point within the area of land(s) to which the application relates (if known):

TQ770284

6. This deposit comprises the following statement(s) and/or declarations (delete Parts B, C, or D where not applicable):

PART B: Statement under section 31(6) of the Highways Act 1980

I, Richard Jesse Piper of Conghurst Farm, am the owner of the land described in paragraph 4 of Part A of this form and shown edged with a red boundary on the map accompanying this statement.

Ways shown purple on the accompanying map are public footpaths Ways shown blue on the accompanying map are restricted byways

No other ways over the land shown edged with a red boundary on the accompanying map have been dedicated as highways.

PART C: Declaration under section 31(6) of the Highways Act 1980

1. [I am/[insert name of owner] is] the owner of the land described in paragraph 4 of Part A of this form and shown [insert colouring] on the map [accompanying this declaration/lodged with [insert name] Council on [insert day, month, year]].

(delete wording in square brackets as appropriate and/or insert information as required)

2. On the [insert day] day of [insert month, year] [I/my/[insert name of owner's] predecessor in title [insert name]] deposited with [insert name] Council, being the appropriate council, a statement accompanied by a map showing [my/[insert name of owner's]] property [insert colouring] which stated that:

[the ways shown [insert colouring] on that map [and on the map accompanying this declaration] had been dedicated as byways open to all traffic]

[the ways shown [insert colouring] on that map [and on the map accompanying this declaration] had been dedicated as restricted byways]

[the ways shown [insert colouring] on that map [and on the map accompanying this declaration] had been dedicated as bridleways]

[the ways shown [insert colouring] on that map [and on the map accompanying this declaration] had been dedicated as footpaths]

[no [other] ways had been dedicated as highways over [my/[insert name of owner's]] property]. (delete wording in square brackets as appropriate and/or insert information as required)

[3. On the [insert day] day of [insert month, year] [I/my/[insert name of owner's] predecessor in title [insert name]] deposited with [insert name] Council, being the appropriate council, a declaration dated [insert day, month, year], stating that no additional ways [other than those marked in the appropriate colour on the map accompanying that declaration] had been dedicated as [byways open to all traffic] [restricted byways] [bridleways] [footpaths] since the deposit of the statement referred to in paragraph 2 above.]

(delete if not applicable and delete wording in square brackets as appropriate and/or insert information as required)

4. No additional ways have been dedicated over the land [insert colouring] on the map [accompanying this declaration/referenced in paragraph 1 above] since the statement dated [insert day, month, year] referred to in paragraph 2 above [since the date of the declaration referred to in paragraph 3 above] [other than those [byways open to all traffic] [restricted byways] [bridleways] [footpaths] marked in the appropriate colour on the map accompanying this declaration] and at the present time [l/[insert name of owner]] [have/has] no intention of dedicating any more public rights of way over [my/the] property. (delete wording in square brackets as appropriate and/or insert information as required)

PART D: Statement under section 15A(1) of the Commons Act 2006

[I am/[insert name of owner] is] the owner of the land described in paragraph 4 of Part A of this form and shown [insert colouring] on the map [accompanying this statement/deposited with [insert name] Council on [insert day, month, year]].

[I/[insert name of owner]] [wish/wishes] to bring to an end any period during which persons may have indulged as of right in lawful sports and pastimes on the whole or any part of the land shown [insert colouring] on the [accompanying map/map referenced above].

(delete wording in square brackets as appropriate and/or insert information as required)

PART E: Additional information relevant to the application (insert any additional information relevant to the application)

N/A

PART F: Statement of Truth (all applicants must complete this Part)

WARNING: If you dishonestly enter information or make a statement that you know is, or might be, untrue or misleading, and intend by doing so to make a gain for yourself or another person, or to cause loss or the risk of loss to another person, you may commit the offence of fraud under section 1 of the Fraud Act 2006, the maximum penalty for which is 10 years' imprisonment or an unlimited fine, or both.

I BELIEVE THAT THE FACTS AND MATTERS CONTAINED IN THIS FORM ARE TRUE

Signatures (of the person making the statement of truth):

Print full names: Mrs Mandy Ashdown acting as agent for Richard Jesse Piper of Conghurst Farm

Date: 26/06/2023

You should keep a copy of the completed form

Data Protection Act 1998 - Fair Processing Notice

The purpose of this Fair Processing Notice is to inform you of the use that will be made of your personal data, as required by the Data Protection Act 1998.

The appropriate authority (see explanation of definition in above guidance notes) in England is the data controller in respect of any personal data that you provide when you complete this form.

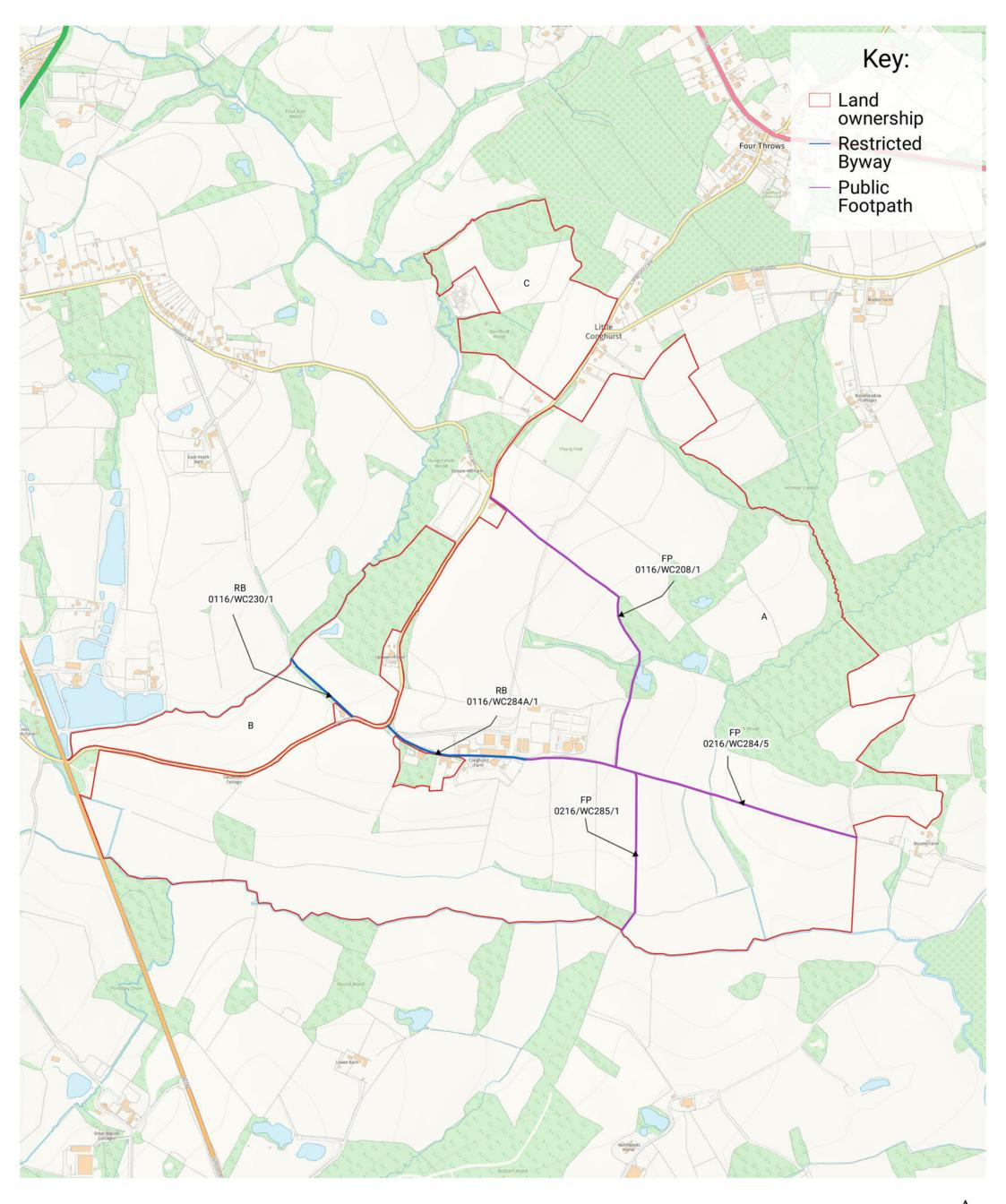
The information that you provide will be used by the appropriate authority in its duties to process applications to deposit statements, maps and declarations under section 31(6) the Highways Act 1980 and statements under section 15A(1) of the Commons Act 2006. The information you provide will also be used by the appropriate authority in its duty to update the registers in which details of such deposits are recorded under the Dedicated Highways (Registers under Section 31A of the Highways Act 1980) (England) Regulations 2007 and the Commons (Registration of Town or Village Greens) and Dedicated Highways (Landowner Statements and Declarations) (England) Regulations 2013.

The appropriate authority is required by the legislation above to maintain a register which holds information provided in this form, which can be inspected online or in person by members of the public on request. It may also be required to release information, including personal data and commercial information, on request under the Environmental Information Regulations 2004 or the Freedom of Information Act 2000. However, the appropriate authority will not permit any unwarranted breach of confidentiality nor will they act in contravention of their obligations under the Data Protection Act 1998.




Supporting map for Landowners Submission at Conghurst Farm, Kent





Produced on Jul 3, 2023. © Crown copyright and database right 2023 (licence number 100059532) Prepared by CLM Ltd 26/06/2023



SCHEDULE 1

Regulation 2(2)(a)

Application Form

Form CA16

Application Form for deposits under section 31(6) of the Highways Act 1980 and section 15A(1) of the Commons Act 2006

PART A: Information relating to the applicant and land to which the application relates (all applicants must complete this Part)

1. Name of appropriate authority to which the application is addressed:

Kent County Council

2. Name and full address (including postcode) of applicant:

Mrs Mandy Ashdown of CLM Ltd, Sackville House, Sackville Lane, Hartfield, East Sussex, TN7 4AW acting as agent on behalf of the landowner Richard Jesse Piper of Conghurst Farm, Conghurst Lane, Hawkhurst, Cranbrook, Kent, TN18 4RW

3. Status of applicant (tick relevant box or boxes):

l am

(a) the owner of the land(s) described in paragraph 4.

(b) X-making this application and the statements/declarations it contains on behalf of Richard

Jesse Piper of Conghurst Farm, Conghurst Lane, Hawkhurst, Cranbrook, Kent, TN18 4RW who is the owner of the land described in paragraph 4 and in my capacity as land agent.

4. Insert description of the land(s) to which the application relates (including full address and postcode):

The land as shown edged red on the attached plan and known as A – land at Conghurst Farm, Conghurst Lane, Hawkhurst, Cranbrook, Kent, TN18 4RW, B – land to West of Conghurst Lane, Hawkhurst, Cranbrook, Kent, TN18 4RW, and C – land to the West of Conghurst Lane and North of Stream Lane, Hawkhurst, Cranbrook, Kent, TN18 4RJ

5. Ordnance Survey six-figure grid reference(s) of a point within the area of land(s) to which the application relates (if known):

TQ770284

6. This deposit comprises the following statement(s) and/or declarations (delete Parts B, C, or D where not applicable):

PART B: Statement under section 31(6) of the Highways Act 1980

I, Richard Jesse Piper of Conghurst Farm, am the owner of the land described in paragraph 4 of Part A of this form and shown edged with a red boundary on the map accompanying this statement.

Ways shown purple on the accompanying map are public footpaths Ways shown blue on the accompanying map are restricted byways

No other ways over the land shown edged with a red boundary on the accompanying map have been dedicated as highways.

PART C: Declaration under section 31(6) of the Highways Act 1980

1. I Richard Jesse Piper am the owner of the land described in paragraph 4 of Part A of this form and shown edged with a red boundary on the map accompanying this declaration and lodged with Kent County Council on the 3rd July 2023.

2. On the 3rd July 2023 Richard Jesse Piper deposited with Kent County Council, being the appropriate council, a statement accompanied by a map showing the property edged red which stated that:

Ways shown purple on the accompanying map are public footpaths Ways shown blue on the accompanying map are restricted byways

No other ways over the land shown edged with a red boundary on the accompanying map have been dedicated as highways.

[3. On the [insert day] day of [insert month, year] [I/my/[insert name of owner's] predecessor in title [insert name]] deposited with [insert name] Council, being the appropriate council, a declaration dated [insert day, month, year], stating that no additional ways [other than those marked in the appropriate colour on the map accompanying that declaration] had been dedicated as [byways open to all traffic] [restricted byways] [bridleways] [footpaths] since the deposit of the statement referred to in paragraph 2 above.]

(delete if not applicable and delete wording in square brackets as appropriate and/or insert information as required)

4. No additional ways have been dedicated over the land edged red on the map accompanying this declaration and referenced in paragraph 1 above since the statement dated 3rd July 2023 referred to in paragraph 2 above other than those restricted byways and footpaths marked in the appropriate colour on the map accompanying this declaration and at the present time I have no intention of dedicating any more public rights of way over the property.

PART D: Statement under section 15A(1) of the Commons Act 2006

[I am/[insert name of owner] is] the owner of the land described in paragraph 4 of Part A of this form and shown [insert colouring] on the map [accompanying this statement/deposited with [insert name] Council on [insert day, month, year]].

[I/[insert name of owner]] [wish/wishes] to bring to an end any period during which persons may have indulged as of right in lawful sports and pastimes on the whole or any part of the land shown [insert colouring] on the [accompanying map/map referenced above].

(delete wording in square brackets as appropriate and/or insert information as required)

PART E: Additional information relevant to the application (insert any additional information relevant to the application)

N/A

PART F: Statement of Truth (all applicants must complete this Part)

WARNING: If you dishonestly enter information or make a statement that you know is, or might be, untrue or misleading, and intend by doing so to make a gain for yourself or another person, or to cause loss or the risk of loss to another person, you may commit the offence of fraud under section 1 of the Fraud Act 2006, the maximum penalty for which is 10 years' imprisonment or an unlimited fine, or both.

I BELIEVE THAT THE FACTS AND MATTERS CONTAINED IN THIS FORM ARE TRUE

Signatures (of the person making the statement of truth):

Print full names: Mrs Mandy Ashdown acting as agent for Richard Jesse Piper of Conghurst Farm

Date: 17th July 2023

You should keep a copy of the completed form

Data Protection Act 1998 - Fair Processing Notice

The purpose of this Fair Processing Notice is to inform you of the use that will be made of your personal data, as required by the Data Protection Act 1998.

The appropriate authority (see explanation of definition in above guidance notes) in England is the data controller in respect of any personal data that you provide when you complete this form.

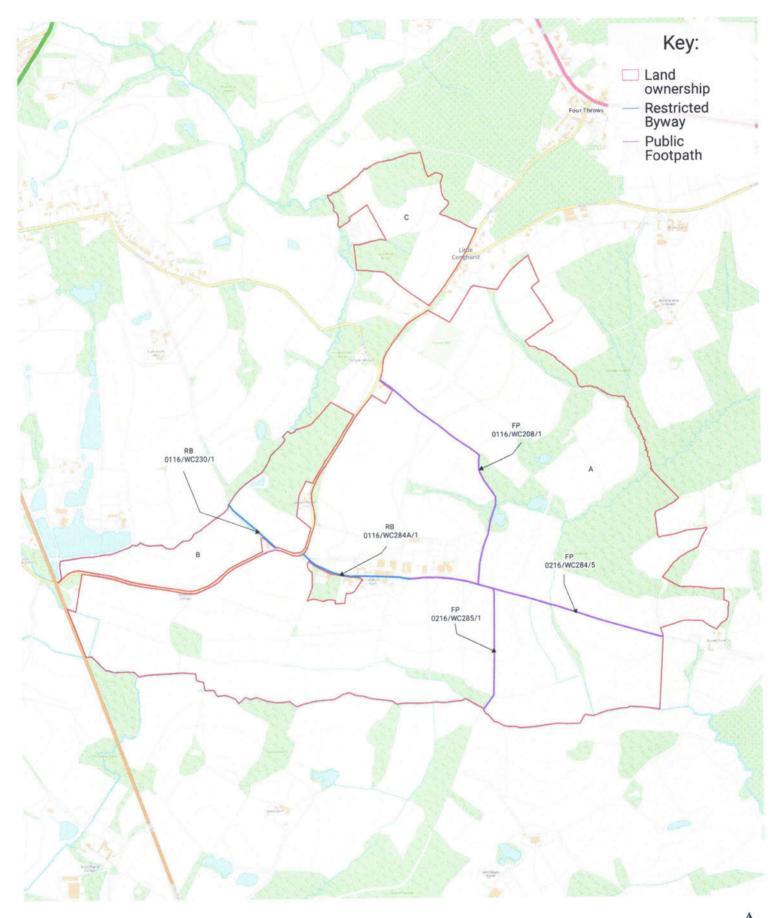
The information that you provide will be used by the appropriate authority in its duties to process applications to deposit statements, maps and declarations under section 31(6) the Highways Act 1980 and statements under section 15A(1) of the Commons Act 2006. The information you provide will also be used by the appropriate authority in its duty to update the registers in which details of such deposits are recorded under the Dedicated Highways (Registers under Section 31A of the Highways Act 1980) (England) Regulations 2007 and the Commons (Registration of Town or Village Greens) and Dedicated Highways (Landowner Statements and Declarations) (England) Regulations 2013.

The appropriate authority is required by the legislation above to maintain a register which holds information provided in this form, which can be inspected online or in person by members of the public on request. It may also be required to release information, including personal data and commercial information, on request under the Environmental Information Regulations 2004 or the Freedom of Information Act 2000. However, the appropriate authority will not permit any unwarranted breach of confidentiality nor will they act in contravention of their obligations under the Data Protection Act 1998.



Supporting map for Landowners Submission at Conghurst Farm, Kent

Land App



Prepared by CLM Ltd 26/06/2023

