KENT COUNTY COUNCIL REGISTER OF DEPOSITS



KCC Reference number: TH/ROW4/HQ/183



Highways Statement

Highways Declaration

Date Deposit application received: 20/08/2009

Date on which any Highways Declaration expires: 16/11/2038

.....

Details of the land:

Districts	Maidstone; Swale
Parishes	Bicknor; Borden, Bredgar, Upchurch
Address & postcode of buildings on land parcels	Dairy & Grove Farm, Bobbing, ME9 8NY; Lower Fields, Hop Garden, Home Farm & Uplands, Street Farm, Washley Hill, Cunobeline & Barnfield, Borden, ME9 8JW; Land at Danaway, land known as Danaway Banks, Borden, ME9 7PS; Lenwood, Rear of Sharpes House, Hearts Delight, Borden, ME9 8HZ; Oad Street Farm, land at Oad Street, Vinson Farm, Part Woodgate Farm, Frid Wood, , Ex Elms, Bowl Reed, Oad Street, Borden, ME9 8LB; Rear of SHop Street Farm, Pan Field, Borden, ME9 8JN; Land at Micketts, Part Lower Fields, Rear of Borden Hall, Wises Lane, Borden, ME9 8LR; Wren's Farm, Motorway

	Field, Borden, ME9 8JE; Washley Hill, Bannister Hill, Borden, ME9 8HY; Firs Farm, Bredgar, ME9 8ET; Land at Deans Bottom, Bredgar, ME9 8BG; Stiff Street Cherry Orchard, Flacks Orchard, Stiff STreet Farm, Stiff Street, Bredgar, ME9 8BD; Rumstead Court, Hucking, ME9 7RU; Shoregate Lane Orchard, Shoregate Lane, Two Plots, Ham Green, land rear of Shakespear House & Ham Green, Greylag, Ham Green Farm, Bayford House & Marshes, land at Callows & Wetham Green, Upchurch, ME9 7HH.
Nearest town/city	Bicknor Borden & Bredgar Upchurch
OS 6-figure grid reference	TQ 840 597 TQ 874 616 TQ 845 690

KCC Contact: Definitive Map Officer

Tel: 03000 41 71 71

Email: prow@kent.gov.uk

Deposit of Statement and Plan Highways Act 1980 s.31 (6)

To Kent County Council

We are and have been since 15 August 1940 the owner within the meaning of the above section of the land known as Dairy and Grove Farm, Bobbing, Sittingbourne, Kent more particularly delineated on the plan accompanying this statement and thereon edged red.

The aforementioned land lies in the parish of Bobbing.

*The ways coloured brown on the said plan have been dedicated as highways with vehicular status.

*The ways coloured green on the said plan have been dedicated as bridleways.

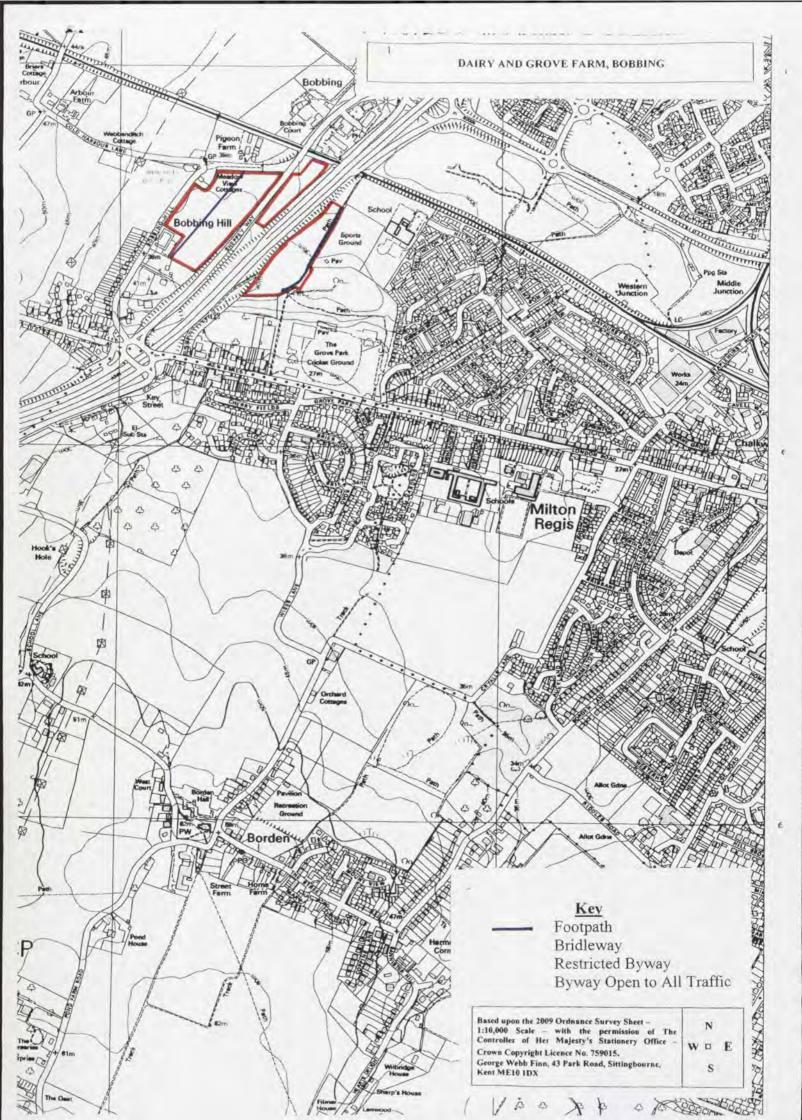
*The ways coloured blue on the said plan have been dedicated as footpaths.

*No other ways over the land have been dedicated as highways.

The deposit shall comprise this statement and accompanying plan.

*Delete as applicable

Signed (Landowner):-		DIRECTO	R/CO SECRETARY)
Name:-	Peter Mair		
Date:	20 August 2009		
Name (Landowner):-	A Hinge & Sons Ltd		
Address: -			
Ciment (Withour)			
Signed (Witness):-			
Name (Witness):-	Chris Hildyard		
Address:-			



TQ86SE

Deposit of Statement and Plan Highways Act 1980 s.31 (6)

To Kent County Council

We are and have been since 22 February 1949 the owner within the meaning of the above section of the land known as Lower Fields, Hop Garden, Home Farm and Uplands, Borden, Sittingbourne, Kent more particularly delineated on the plan accompanying this statement and thereon edged red.

The aforementioned land lies in the parishes of Borden and Tunstall.

*The ways coloured brown on the said plan have been dedicated as highways with vehicular status.

*The ways coloured green on the said plan have been dedicated as bridleways.

*The ways coloured blue on the said plan have been dedicated as footpaths.

*No other ways over the land have been dedicated as highways.

The deposit shall comprise this statement and accompanying plan.

20 August 2009

Chris Hildyard

A Hinge & Sons Ltd

*Delete as applicable

Signed (Landowner):-

Name:-

Date:

Name (Landowner):-

Address: -

Signed (Witness):-

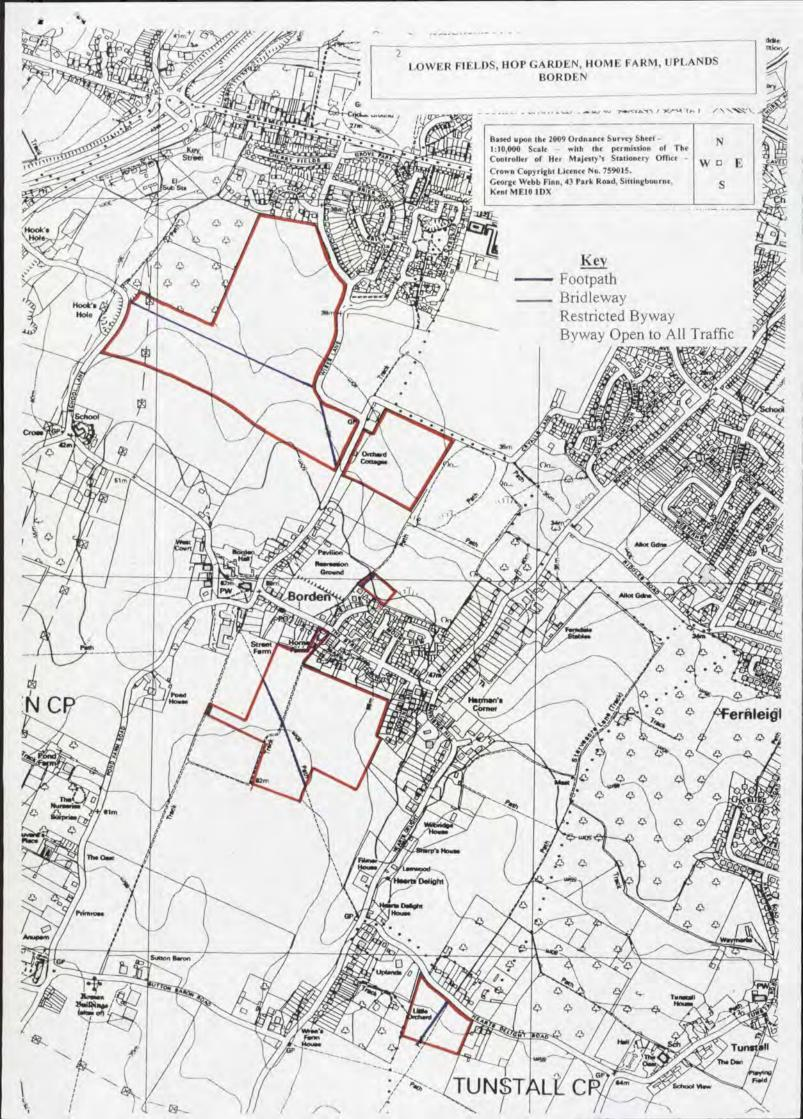
Name (Witness):-

Address:-

2



... (DIRECTOR/CO SECRETARY)



TQ865E

Deposit of Statement and Plan Highways Act 1980 s.31 (6)

To Kent County Council

÷

We are and have been since 31 December 1946 the owner within the meaning of the above section of the land known as Land at Danaway, Borden, Sittingbourne, Kent more particularly delineated on the plan accompanying this statement and thereon edged red.

The aforementioned land lies in the parish of Borden.

*The ways coloured brown on the said plan have been dedicated as highways with vehicular status.

*The ways coloured green on the said plan have been dedicated as bridleways.

*The ways coloured blue on the said plan have been dedicated as footpaths.

*No other ways over the land have been dedicated as highways.

The deposit shall comprise this statement and accompanying plan.

*Delete as applicable

Signed (Landowner):-

Name:-

Date:

Name (Landowner):-

Address: -

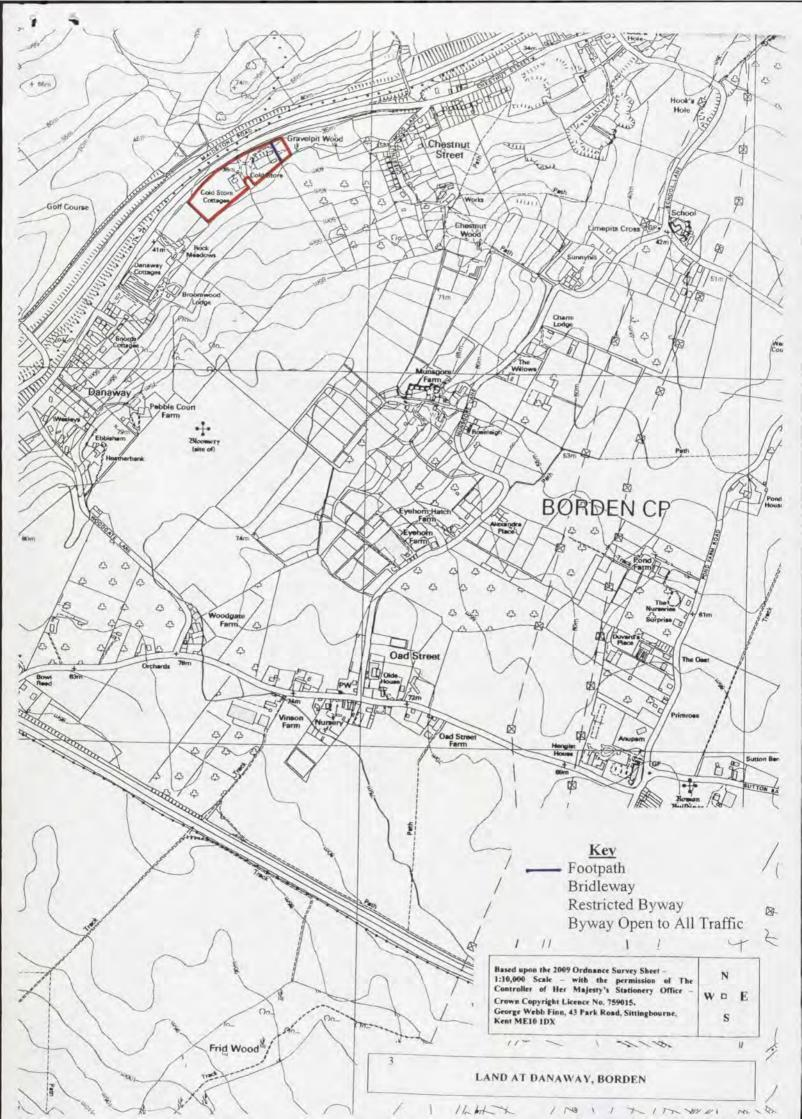
Signed (Witness):-

Name (Witness):-

Address:-



Chris Hildyard



TREGSE

Deposit of Statement and Plan Highways Act 1980 s.31 (6)

To Kent County Council

1

We are and have been since 12 November 1942 the owner within the meaning of the above section of the land known as Street Farm, Washley Hill, Cunobeline and Barnfield, Borden, Sittingbourne, Kent more particularly delineated on the plan accompanying this statement and thereon edged red.

The aforementioned land lies in the parish of Borden.

*The ways coloured brown on the said plan have been dedicated as highways with vehicular status.

*The ways coloured green on the said plan have been dedicated as bridleways.

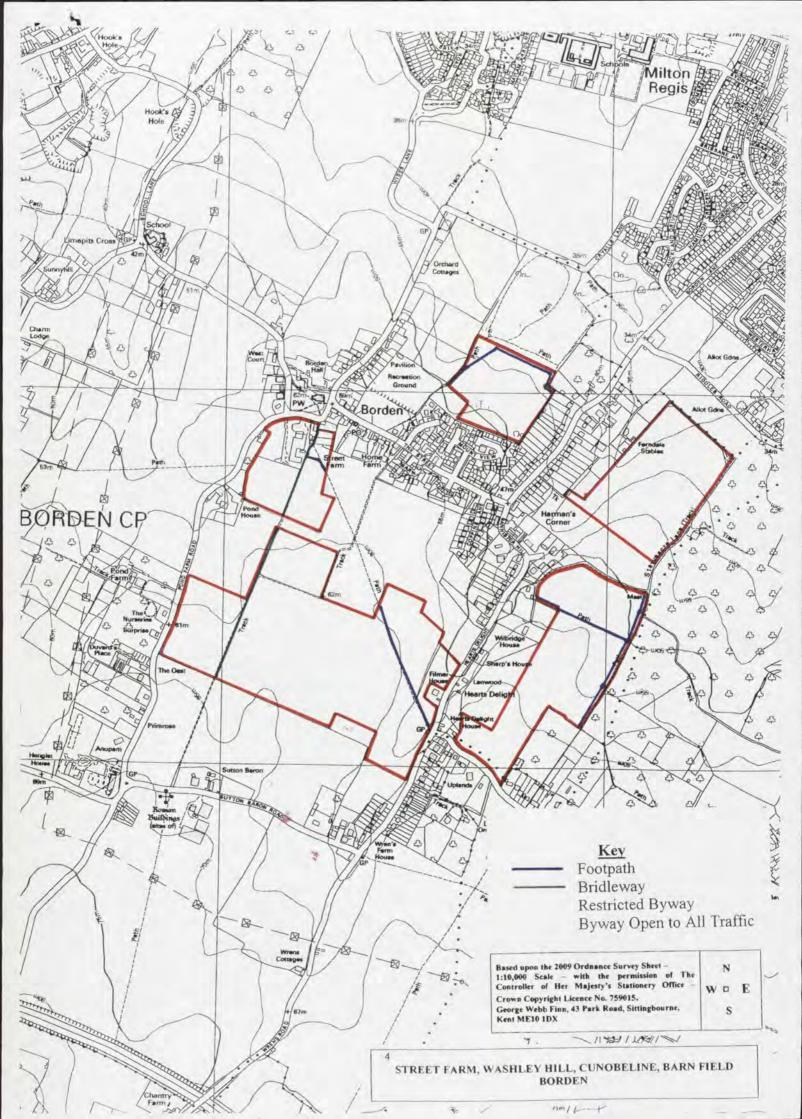
*The ways coloured blue on the said plan have been dedicated as footpaths.

*No other ways over the land have been dedicated as highways.

The deposit shall comprise this statement and accompanying plan.

*Delete as applicable

Signed (Landowner):-		(DIRECTOR/CO SECRETARY)
Name:-	Peter Mair	
Date:	20 August 2009	
Name (Landowner):-	A Hinge & Sons Ltd	
Address: -		
Signed (Witness):-		
Name (Witness):-	Chris Hildyard	
Address:-		



TORGSE

Deposit of Statement and Plan Highways Act 1980 s.31 (6)

To Kent County Council

We are and have been since 4 January 1954 the owner within the meaning of the above section of the land known as Lenwood, Borden, Sittingbourne, Kent more particularly delineated on the plan accompanying this statement and thereon edged red.

The aforementioned land lies in the parish of Borden.

*The ways coloured brown on the said plan have been dedicated as highways with vehicular status.

*The ways coloured green on the said plan have been dedicated as bridleways.

*The ways coloured blue on the said plan have been dedicated as footpaths.

*No other ways over the land have been dedicated as highways.

The deposit shall comprise this statement and accompanying plan.

*Delete as applicable

Signed (Landowner):-

Name:-

Date:

Name (Landowner):-

Address: -

Signed (Witness):-

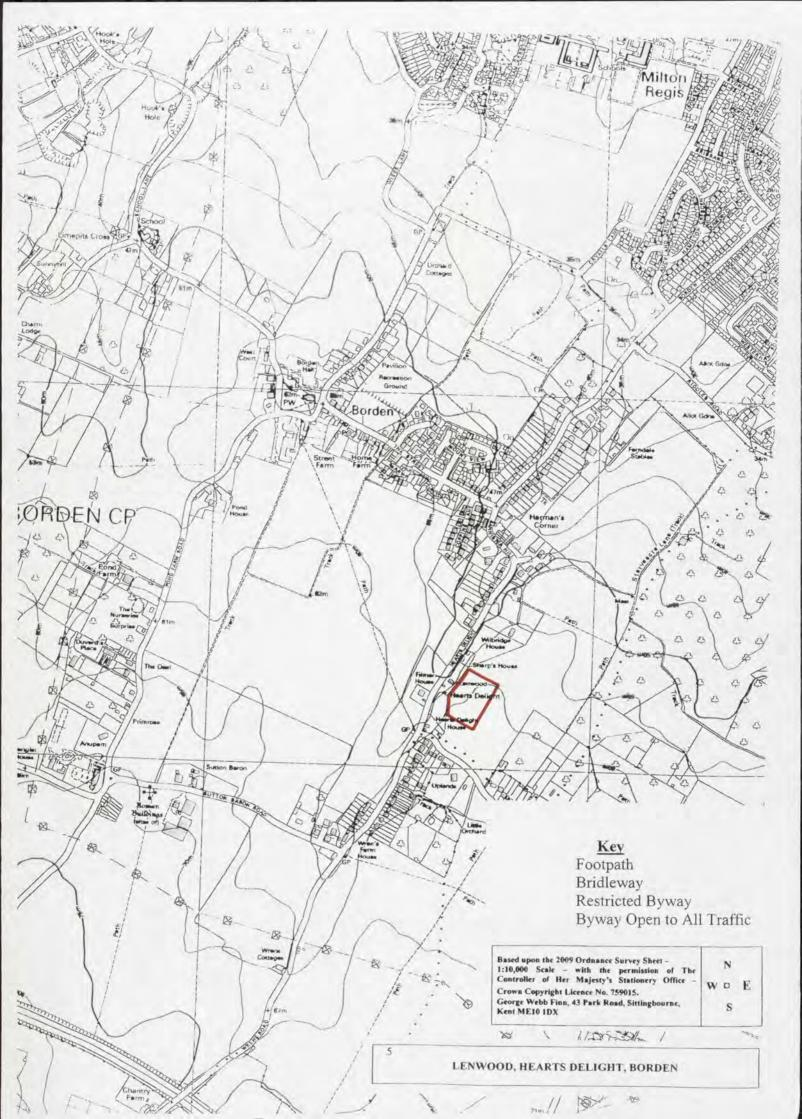
Name (Witness):-

Address:-





Chris Hildyard



Deposit of Statement and Plan Highways Act 1980 s.31 (6)

To Kent County Council

We are and have been since 16 February 1984 the owner within the meaning of the above section of the land known as Oad Street Farm, Borden, Sittingbourne, Kent more particularly delineated on the plan accompanying this statement and thereon edged red.

The aforementioned land lies in the parish of Borden.

*The ways coloured brown on the said plan have been dedicated as highways with vehicular status.

*The ways coloured green on the said plan have been dedicated as bridleways.

*The ways coloured blue on the said plan have been dedicated as footpaths.

*No other ways over the land have been dedicated as highways.

The deposit shall comprise this statement and accompanying plan.

*Delete as applicable

Signed (Landowner):-

Name:-

Date:

Name (Landowner):-

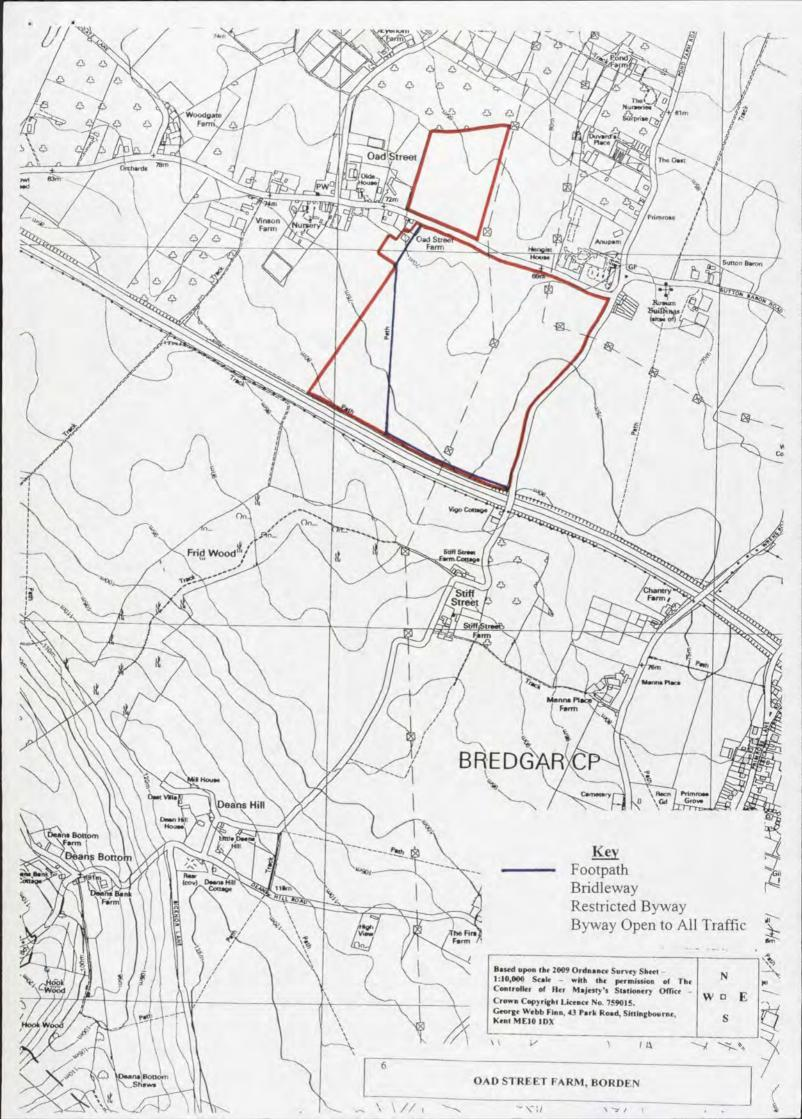
Address: -

Signed (Witness):-

Name (Witness):-

Address:-





Deposit of Statement and Plan Highways Act 1980 s.31 (6)

To Kent County Council

We are and have been since 12 March 1979 the owner within the meaning of the above section of the land known as Land at Oad Street, Borden, Sittingbourne, Kent more particularly delineated on the plan accompanying this statement and thereon edged red.

The aforementioned land lies in the parish of Borden.

*The ways coloured brown on the said plan have been dedicated as highways with vehicular status.

*The ways coloured green on the said plan have been dedicated as bridleways.

*The ways coloured blue on the said plan have been dedicated as footpaths.

*No other ways over the land have been dedicated as highways.

The deposit shall comprise this statement and accompanying plan.

*Delete as applicable

Signed (Landowner):-

Name:-

Date:

Name (Landowner):-

Address: -

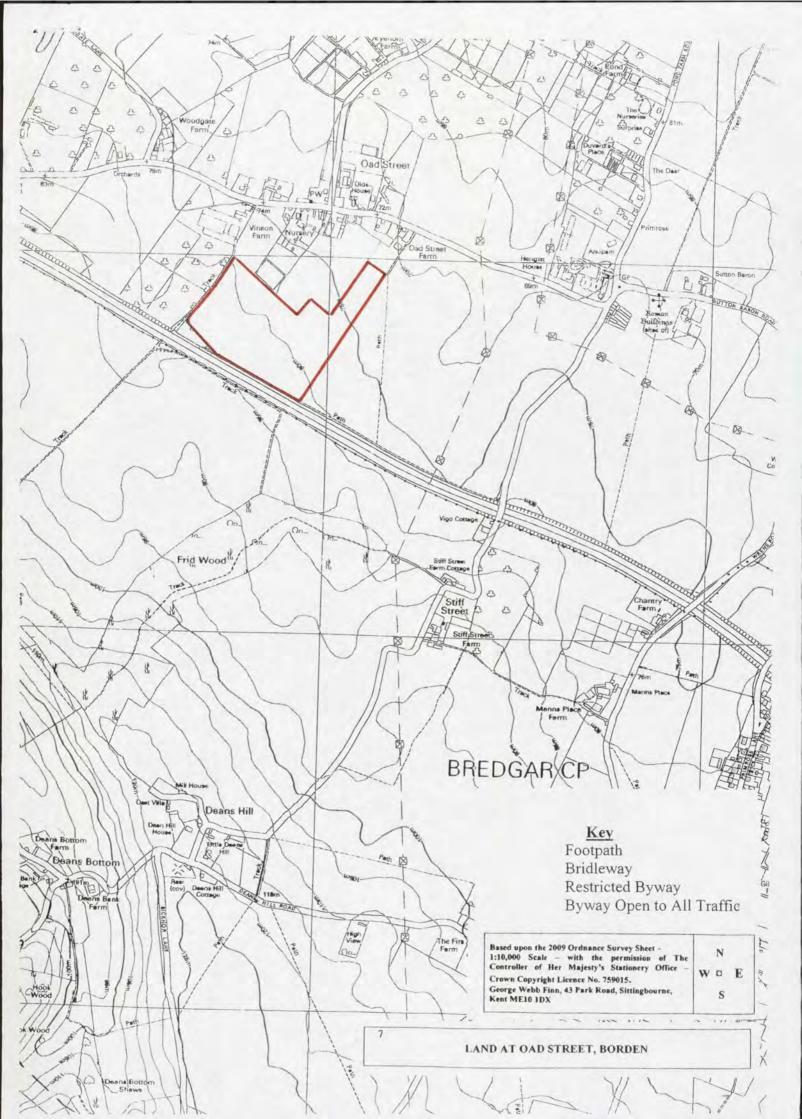
Signed (Witness):-

Name (Witness):-

Address:-

DIREC Peter Mair 20 August 2009 A Hinge & Sons Ltd Chris Hildyard

DIRECTOR/CO SECRETARY)



Deposit of Statement and Plan Highways Act 1980 s.31 (6)

To Kent County Council

We are and have been since 11 February 1965 the owner within the meaning of the above section of the land known as Land at Oad Street, Borden, Sittingbourne, Kent more particularly delineated on the plan accompanying this statement and thereon edged red.

The aforementioned land lies in the parish of Borden.

*The ways coloured brown on the said plan have been dedicated as highways with vehicular status.

*The ways coloured green on the said plan have been dedicated as bridleways.

*The ways coloured blue on the said plan have been dedicated as footpaths.

*No other ways over the land have been dedicated as highways.

The deposit shall comprise this statement and accompanying plan.

*Delete as applicable

Signed (Landowner):-

Name:-

Date:

Name (Landowner):-

Address: -

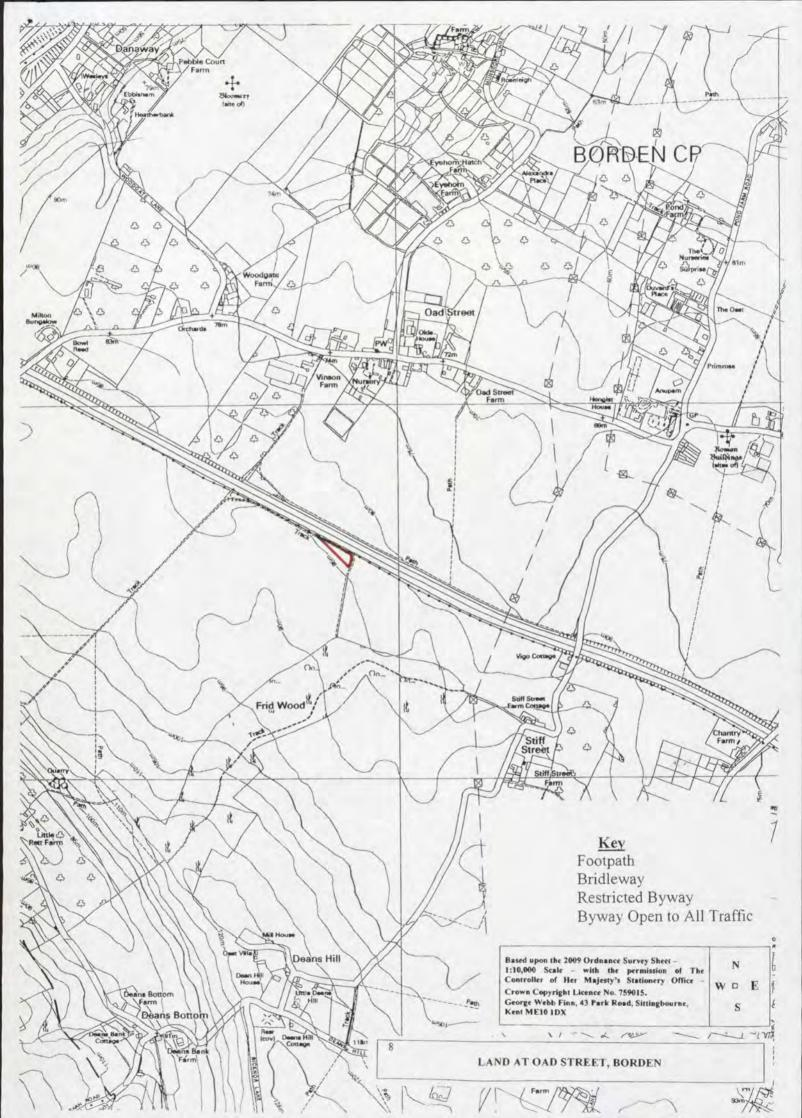
Signed (Witness):-

Name (Witness):-

Address:-

.... (DIRECTOR/CO SECRETARY) Peter Mair 20 August 2009 A Hinge & Sons Ltd

Chris Hildyard



TQ865E

Deposit of Statement and Plan Highways Act 1980 s.31 (6)

To Kent County Council

We are and have been since 3 May 1963 the owner within the meaning of the above section of the land known as Vinson Farm, Oad Street, Borden, Sittingbourne, Kent more particularly delineated on the plan accompanying this statement and thereon edged red.

The aforementioned land lies in the parish of Borden.

*The ways coloured brown on the said plan have been dedicated as highways with vehicular status.

*The ways coloured green on the said plan have been dedicated as bridleways.

*The ways coloured blue on the said plan have been dedicated as footpaths.

*No other ways over the land have been dedicated as highways.

The deposit shall comprise this statement and accompanying plan.

Peter Mair

20 August 2009

A Hinge & Sons Ltd

*Delete as applicable

Signed (Landowner):-

Name:-

Date:

Name (Landowner):-


Address: -

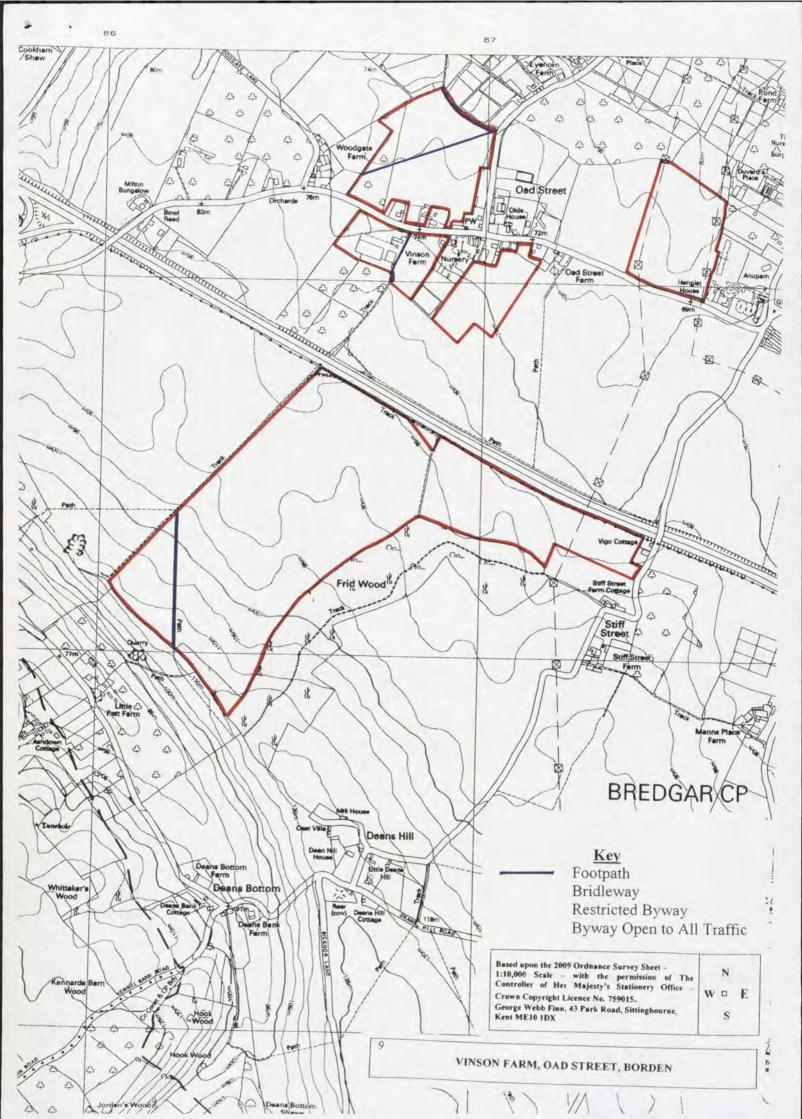
Signed (Witness):-

Name (Witness):-

Address:-

. (DIRECTOR/CO SECRETARY)





TQ865E

Deposit of Statement and Plan Highways Act 1980 s.31 (6)

To Kent County Council

We are and have been since 22 May 1962 the owner within the meaning of the above section of the land known as Part Woodgate Farm, Oad Street, Borden, Sittingbourne, Kent more particularly delineated on the plan accompanying this statement and thereon edged red.

The aforementioned land lies in the parish of Borden.

*The ways coloured brown on the said plan have been dedicated as highways with vehicular status.

*The ways coloured green on the said plan have been dedicated as bridleways.

*The ways coloured blue on the said plan have been dedicated as footpaths.

*No other ways over the land have been dedicated as highways.

The deposit shall comprise this statement and accompanying plan.

*Delete as applicable

Signed ((Landowner)) (
Signed	Lanuowner	1

Name:-

Date:

Name (Landowner):-

Address: -

Signed (Witness):-

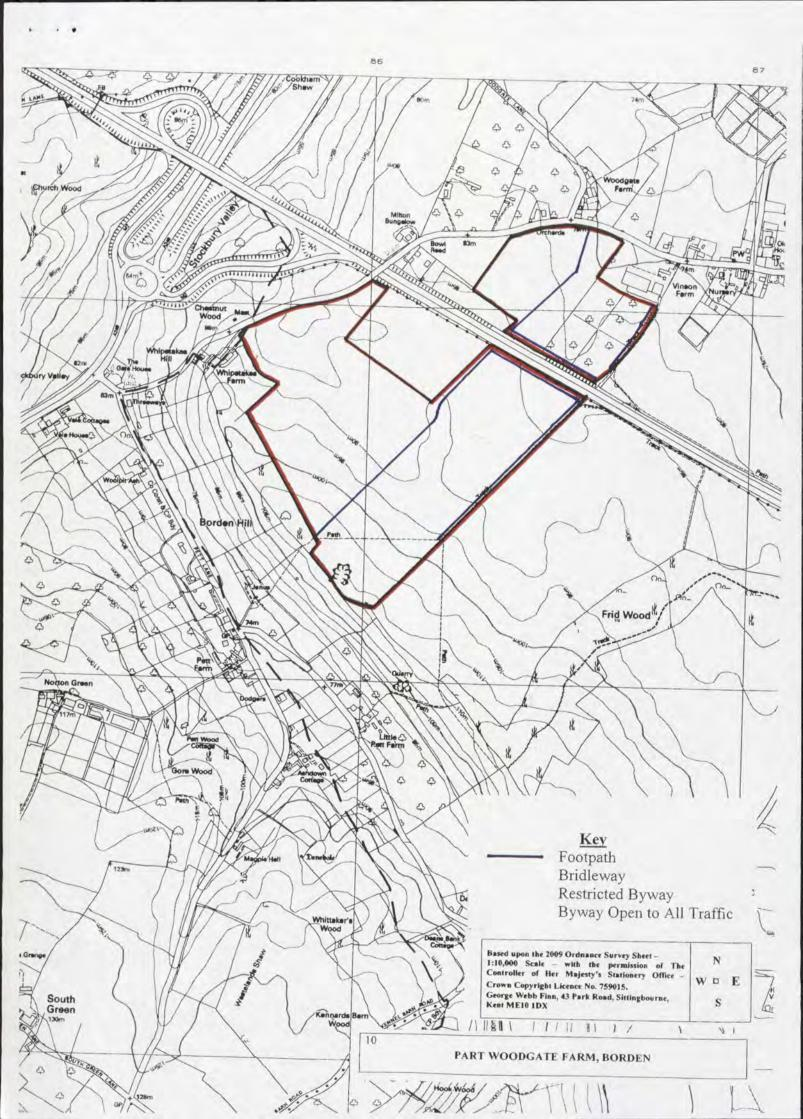
Name (Witness):-

Address:-

..... Peter Mair 20 August 2009 A Hinge & Sons Ltd

Chris Hildyard





(DIRECTOR/CO SECRETARY)

DEPOSIT OF STATEMENT AND PLAN

Deposit of Statement and Plan Highways Act 1980 s.31 (6)

To Kent County Council

We are and have been since 27 May 1968 the owner within the meaning of the above section of the land known as Firs Farm, Bredgar, Sittingbourne, Kent more particularly delineated on the plan accompanying this statement and thereon edged red.

The aforementioned land lies in the parish of Bredgar.

*The ways coloured brown on the said plan have been dedicated as highways with vehicular status.

*The ways coloured green on the said plan have been dedicated as bridleways.

*The ways coloured blue on the said plan have been dedicated as footpaths.

*No other ways over the land have been dedicated as highways.

The deposit shall comprise this statement and accompanying plan.

Peter Mair

*Delete as applicable

Signed (Landowner):-

Name:-

Date:

Name (Landowner):-


Address: -

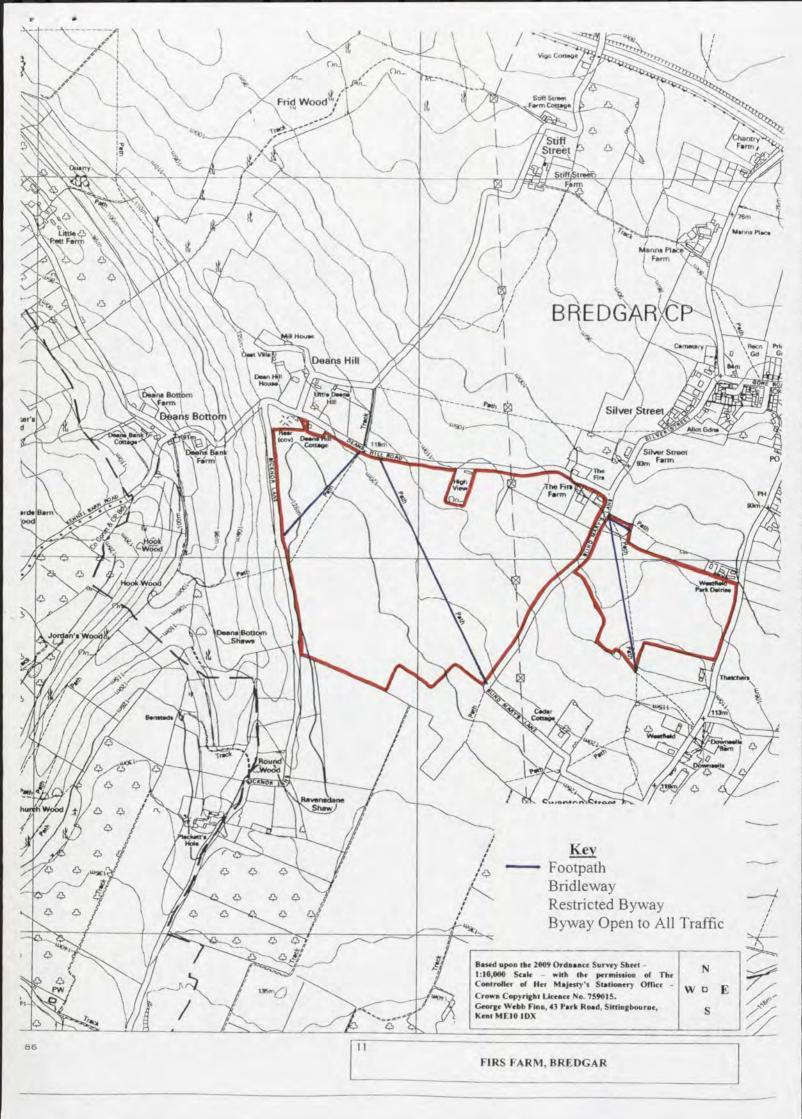
Signed (Witness):-

Name (Witness):-

Address:-







T285NW

Deposit of Statement and Plan Highways Act 1980 s.31 (6)

To Kent County Council

We are and have been since 6 December 1962 the owner within the meaning of the above section of the land known as Rumstead Court Farm (South), Hucking, Maidstone, Kent more particularly delineated on the plan accompanying this statement and thereon edged red.

The aforementioned land lies in the parish of Hucking.

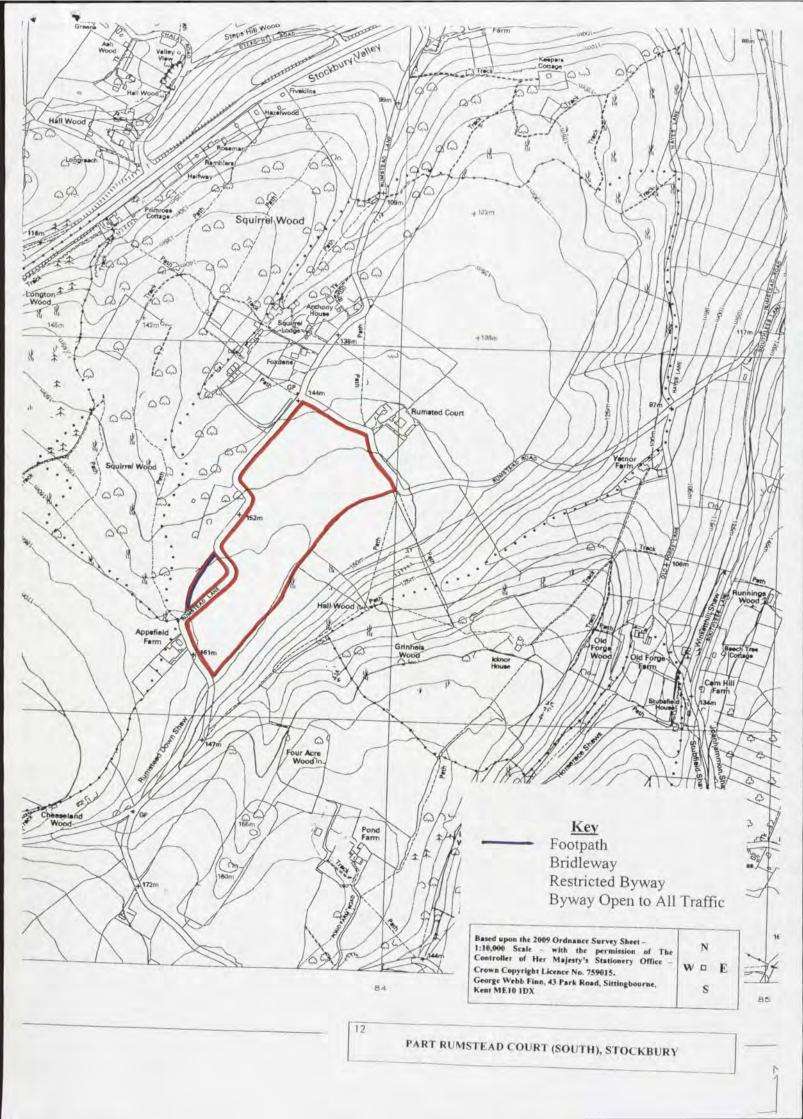
*The ways coloured brown on the said plan have been dedicated as highways with vehicular status.

*The ways coloured green on the said plan have been dedicated as bridleways.

*The ways coloured blue on the said plan have been dedicated as footpaths.

*No other ways over the land have been dedicated as highways.

The deposit shall comprise this statement and accompanying plan.



Deposit of Statement and Plan Highways Act 1980 s.31 (6)

To Kent County Council

We are and have been since 27 June 1956 the owner within the meaning of the above section of the land known as Rumstead Court Farm (North), Hucking, Maidstone, Kent more particularly delineated on the plan accompanying this statement and thereon edged red.

The aforementioned land lies in the parish of Hucking.

*The ways coloured brown on the said plan have been dedicated as highways with vehicular status.

*The ways coloured green on the said plan have been dedicated as bridleways.

*The ways coloured blue on the said plan have been dedicated as footpaths.

*No other ways over the land have been dedicated as highways.

The deposit shall comprise this statement and accompanying plan.

*Delete as applicable

Signed ((Landowner)):-
DIMITOR I	L'unite o miller	

Name:-

Date:

Name (Landowner):-

Address: -

Signed (Witness):-

Name (Witness):-

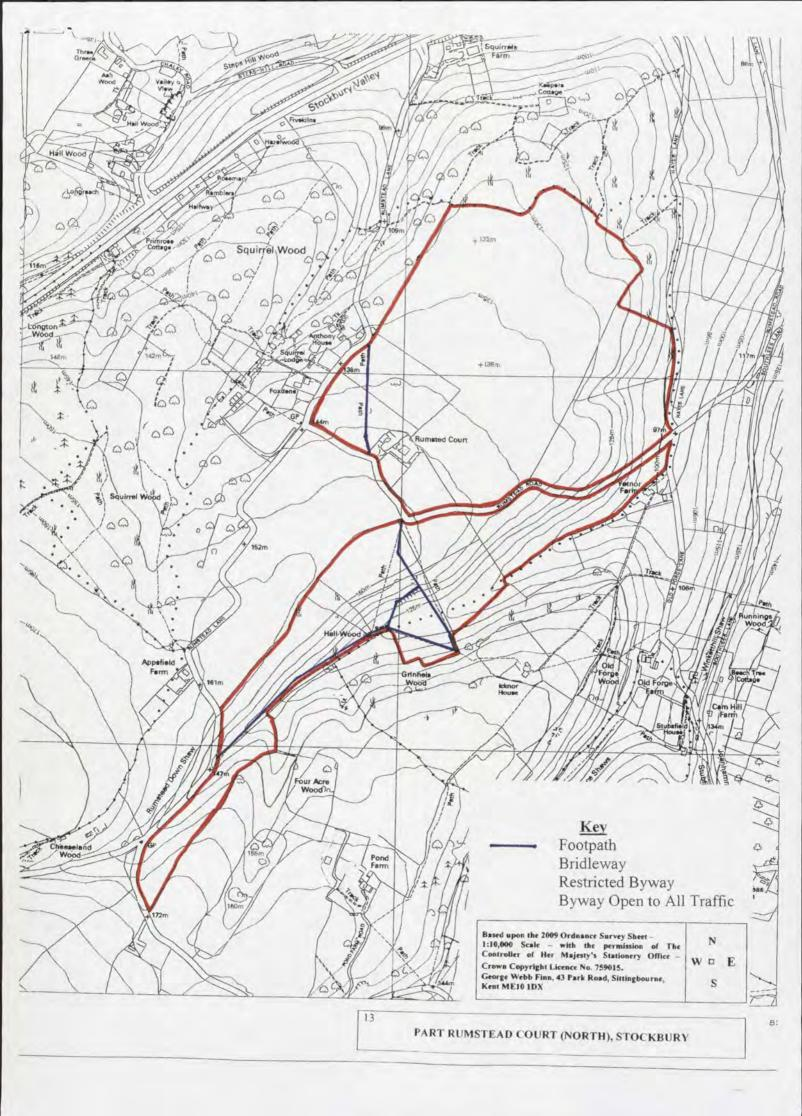
Address:-



(DIRECTOR/CO SECRETARY)



Chris Hildyard



Deposit of Statement and Plan Highways Act 1980 s.31 (6)

To Kent County Council

4

We are and have been since 14 September 1984 the owner within the meaning of the above section of the land known as Land at Deans Bottom, Bredgar, Sittingbourne, Kent more particularly delineated on the plan accompanying this statement and thereon edged red.

The aforementioned land lies in the parish of Bicknor and Bredgar.

*The ways coloured brown on the said plan have been dedicated as highways with vehicular status.

*The ways coloured green on the said plan have been dedicated as bridleways.

*The ways coloured blue on the said plan have been dedicated as footpaths.

*No other ways over the land have been dedicated as highways.

The deposit shall comprise this statement and accompanying plan.

*Delete as applicable

Signed (Landowner):-

Name:-

Date:

Name (Landowner):-

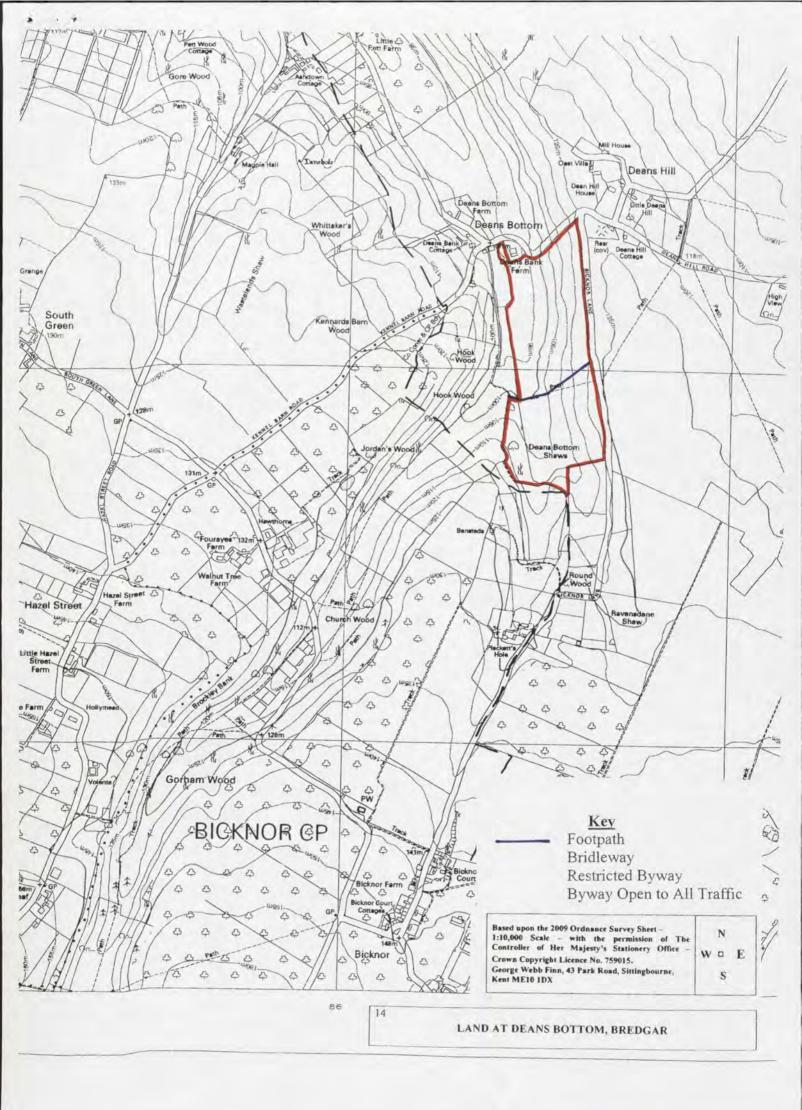
Address: -

Signed (Witness):-

Name (Witness):-

Address:-





Deposit of Statement and Plan Highways Act 1980 s.31 (6)

To Kent County Council

We are and have been since 16 February 1984 the owner within the meaning of the above section of the land known as Frid Wood, Borden, Sittingbourne, Kent more particularly delineated on the plan accompanying this statement and thereon edged red.

The aforementioned land lies in the parish of Borden.

*The ways coloured brown on the said plan have been dedicated as highways with vehicular status.

*The ways coloured green on the said plan have been dedicated as bridleways.

*The ways coloured blue on the said plan have been dedicated as footpaths.

*No other ways over the land have been dedicated as highways.

The deposit shall comprise this statement and accompanying plan.

*Delete as applicable

Signed (Landowner):-

Name:-

Date:

Name (Landowner):-

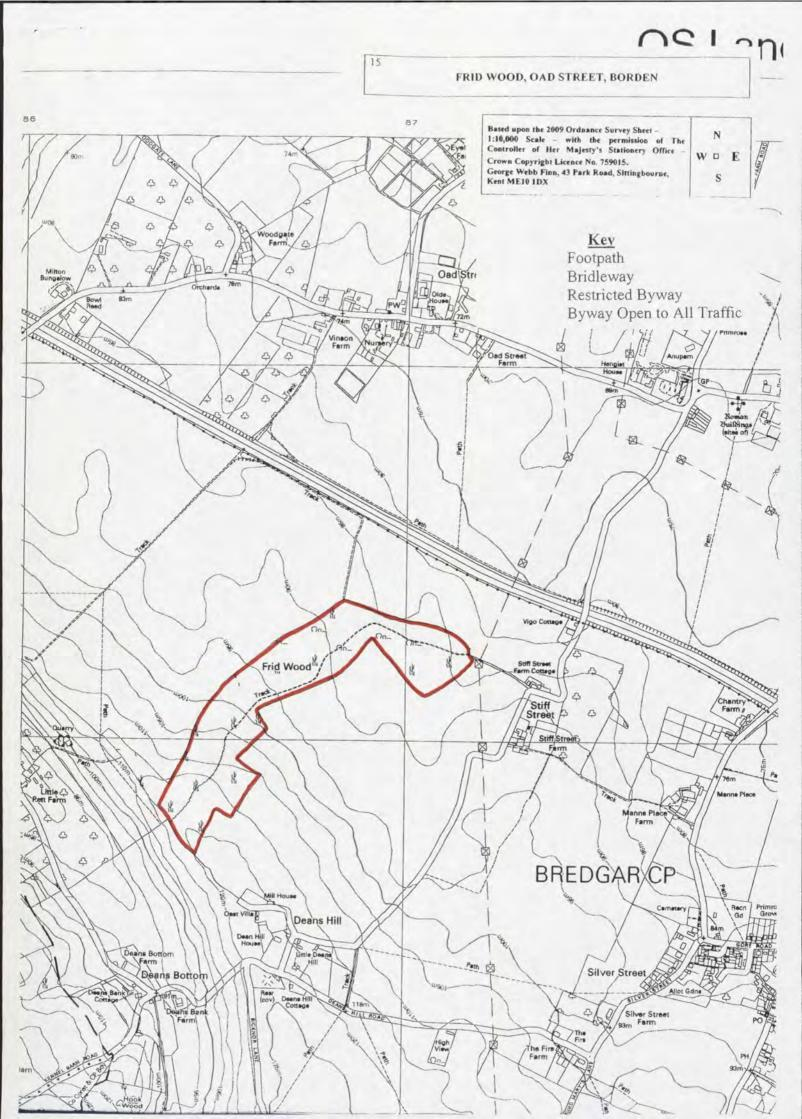
Address: -

Signed (Witness):-

Name (Witness):-

Address:-





Deposit of Statement and Plan Highways Act 1980 s.31 (6)

To Kent County Council

We are and have been since 28 September 1972 the owner within the meaning of the above section of the land known as Rear of Shop Street Farm, Borden, Sittingbourne, Kent more particularly delineated on the plan accompanying this statement and thereon edged red.

The aforementioned land lies in the parish of Borden.

*The ways coloured brown on the said plan have been dedicated as highways with vehicular status.

*The ways coloured green on the said plan have been dedicated as bridleways.

*The ways coloured blue on the said plan have been dedicated as footpaths.

*No other ways over the land have been dedicated as highways.

The deposit shall comprise this statement and accompanying plan.

*Delete as applicable

Signed (Landowner):

Name:

Peter Mair

Date:

20 August 2009

Name (Landowner):

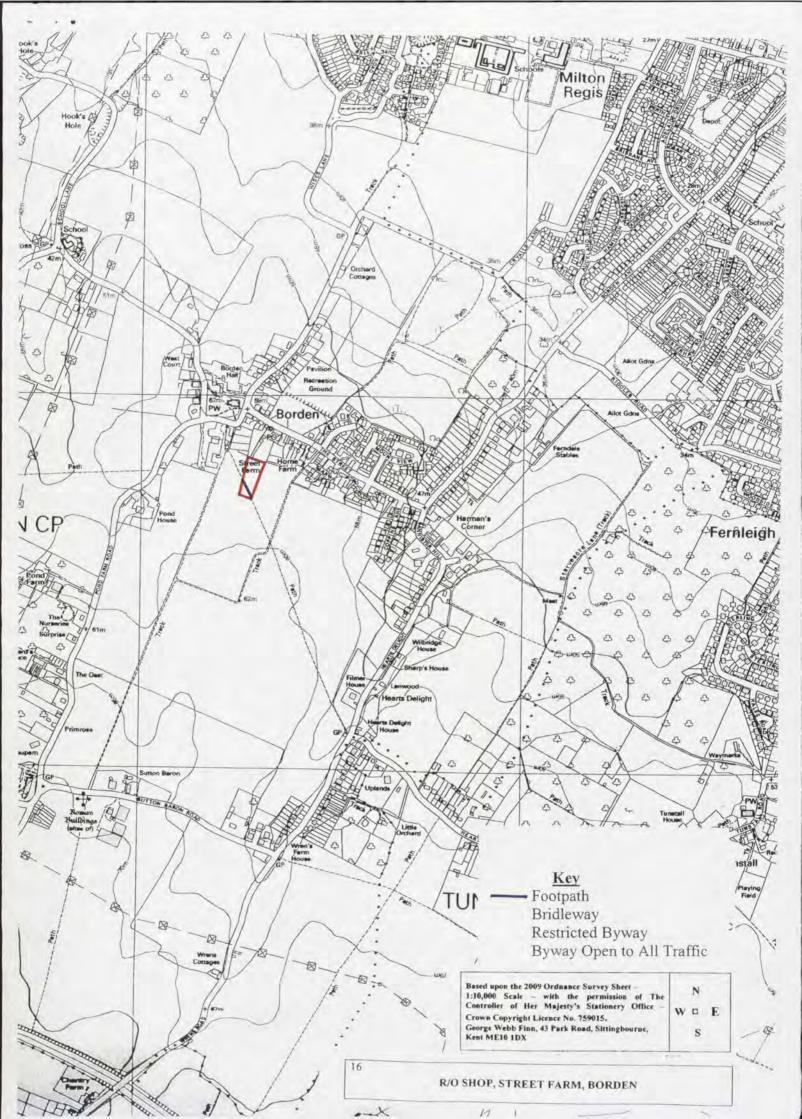
A Hinge & Sons Ltd

Address:

Signed (Witness):

Name (Witness):

Chris Hildyard



TQ865E

Deposit of Statement and Plan Highways Act 1980 s.31 (6)

To Kent County Council

6

We are and have been since 5 August 1981 the owner within the meaning of the above section of the land known as Pond Field, Borden, Sittingbourne, Kent more particularly delineated on the plan accompanying this statement and thereon edged red.

The aforementioned land lies in the parish of Borden.

*The ways coloured brown on the said plan have been dedicated as highways with vehicular status.

*The ways coloured green on the said plan have been dedicated as bridleways.

*The ways coloured blue on the said plan have been dedicated as footpaths.

*No other ways over the land have been dedicated as highways.

The deposit shall comprise this statement and accompanying plan.

*Delete as applicable

Signed (Landowner):-

Name:-

Date:

Name (Landowner):-

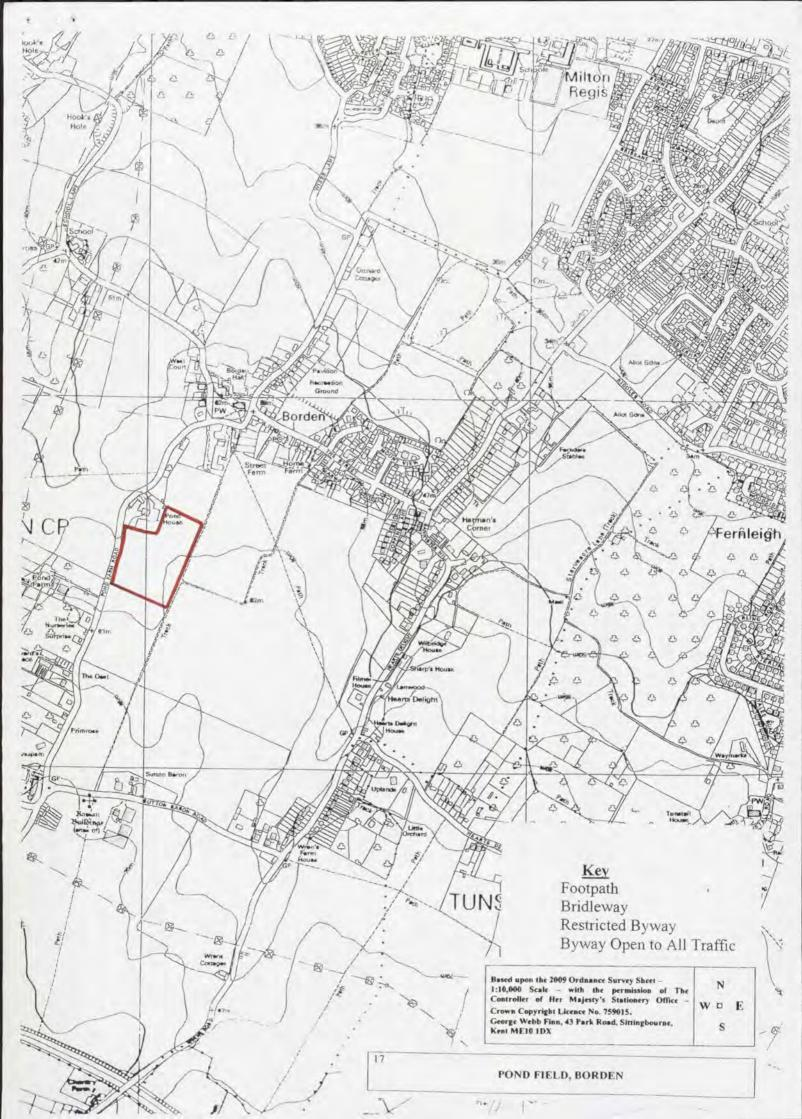
Address: -

Signed (Witness):-

Name (Witness):-

Address:-

DIRECTOR/CO SECRETARY)
Peter Mair
20 August 2009
A Hinge & Sons Ltd
....
Chris Hildyard



Deposit of Statement and Plan Highways Act 1980 s.31 (6)

To Kent County Council

We are and have been since 17 September 1970 the owner within the meaning of the above section of the land known as Land at Micketts, Wises Lane, Borden, Sittingbourne, Kent more particularly delineated on the plan accompanying this statement and thereon edged red.

The aforementioned land lies in the parish of Borden.

*The ways coloured brown on the said plan have been dedicated as highways with vehicular status.

*The ways coloured green on the said plan have been dedicated as bridleways.

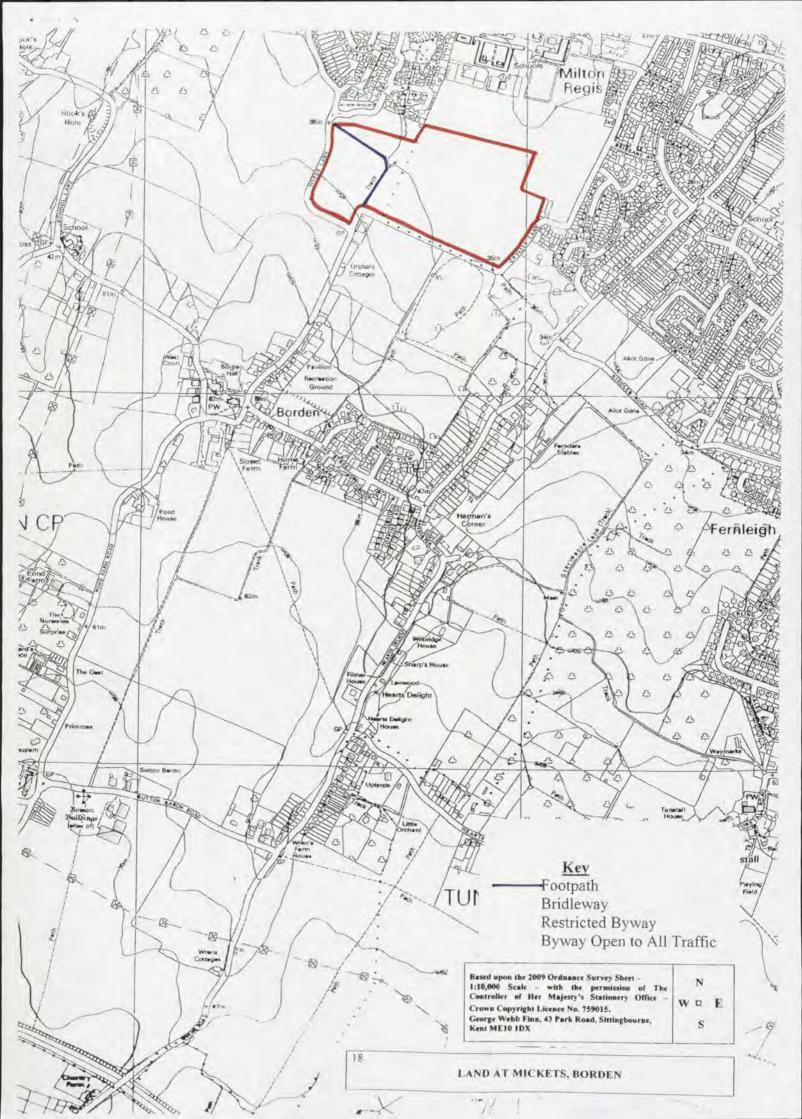
*The ways coloured blue on the said plan have been dedicated as footpaths.

*No other ways over the land have been dedicated as highways.

The deposit shall comprise this statement and accompanying plan.

*Delete as applicable

Signed (Landowner):-		(DIRECTOR/CO SECRETARY)
Name:-	Peter Mair	
Date:	20 August 2009	
Name (Landowner):-	A Hinge & Sons Ltd	
Address: -		
Signed (Witness):-		
Name (Witness):-	Chris Hildyard	
Address:-		



Deposit of Statement and Plan Highways Act 1980 s.31 (6)

To Kent County Council

We are and have been since 11 November 1994 the owner within the meaning of the above section of the land known as Rear of Borden Hall, Borden, Sittingbourne, Kent more particularly delineated on the plan accompanying this statement and thereon edged red.

The aforementioned land lies in the parish of Borden.

*The ways coloured brown on the said plan have been dedicated as highways with vehicular status.

*The ways coloured green on the said plan have been dedicated as bridleways.

*The ways coloured blue on the said plan have been dedicated as footpaths.

*No other ways over the land have been dedicated as highways.

The deposit shall comprise this statement and accompanying plan.

*Delete as applicable

Signed (Landowner):-

Name:-

Date:

Name (Landowner):-

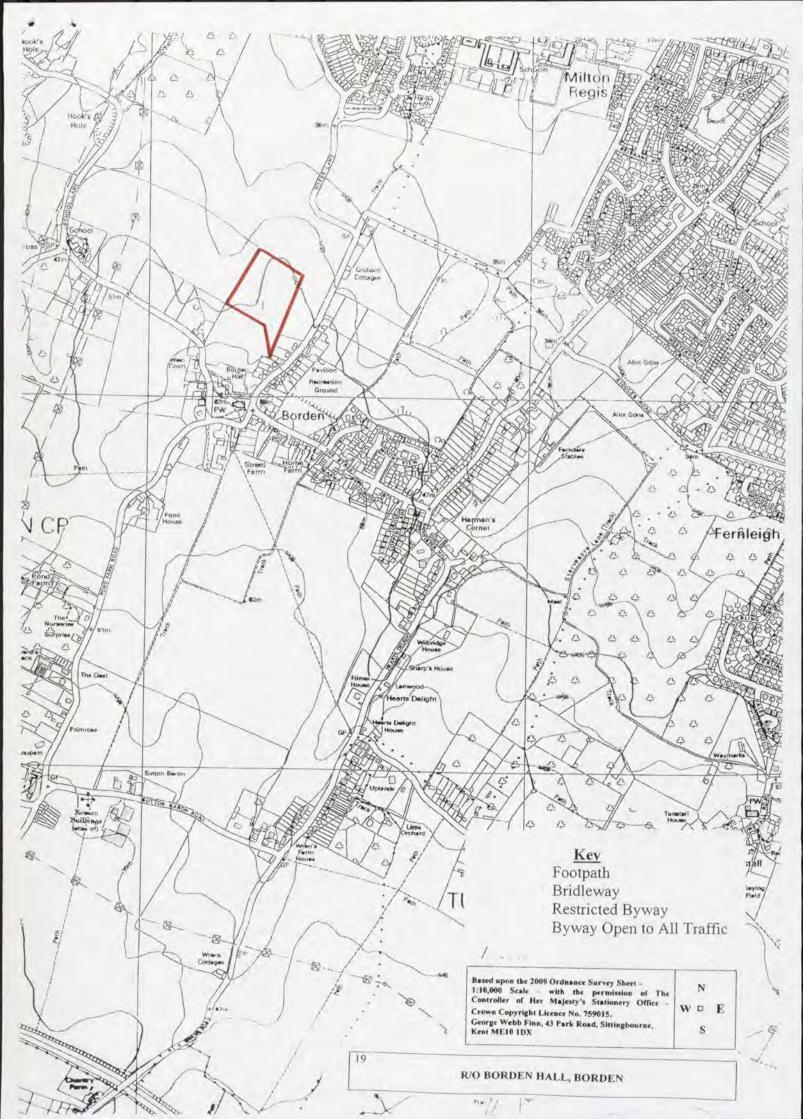
Address: -

Signed (Witness):-

Name (Witness):-

Address:-

... (DIRECTOR/CO SECRETARY) Peter Mair ^V 20 August 2009 A Hinge & Sons Ltd



Deposit of Statement and Plan Highways Act 1980 s.31 (6)

To Kent County Council

. .

We are and have been since 27 October 1994 the owner within the meaning of the above section of the land known as Part Lower Fields, Wises Lane, Borden, Sittingbourne, Kent more particularly delineated on the plan accompanying this statement and thereon edged red.

The aforementioned land lies in the parish of Borden.

*The ways coloured brown on the said plan have been dedicated as highways with vehicular status.

*The ways coloured green on the said plan have been dedicated as bridleways.

*The ways coloured blue on the said plan have been dedicated as footpaths.

*No other ways over the land have been dedicated as highways.

The deposit shall comprise this statement and accompanying plan.

*Delete as applicable

Signed (Landowner):-

Name:-

Date:

Name (Landowner):-

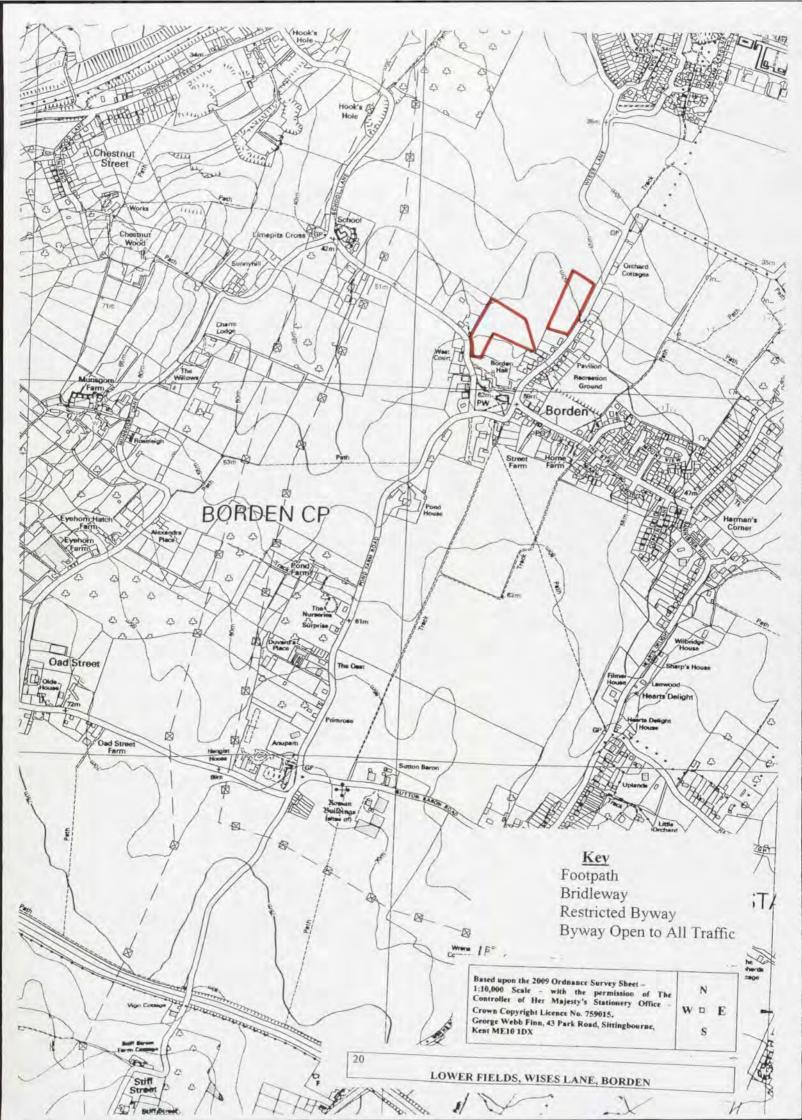
Address: -

Signed (Witness):-

Name (Witness):-

Address:-

DIRECTOR/CO SECRETARY)
Peter Mair
20 August 2009
A Hinge & Sons Ltd
.....
Chris Hildyard



Deposit of Statement and Plan Highways Act 1980 s.31 (6)

To Kent County Council

We are and have been since 19 April 2005 the owner within the meaning of the above section of the land known as Stiff Street Cherry Orchard, Bredgar, Sittingbourne, Kent more particularly delineated on the plan accompanying this statement and thereon edged red.

The aforementioned land lies in the parish of Bredgar.

*The ways coloured brown on the said plan have been dedicated as highways with vehicular status.

*The ways coloured green on the said plan have been dedicated as bridleways.

*The ways coloured blue on the said plan have been dedicated as footpaths.

*No other ways over the land have been dedicated as highways.

The deposit shall comprise this statement and accompanying plan.

*Delete as applicable

Signed	(Landowner):-	
Digneu	(Lundowner).	

Name:-

Date:

Name (Landowner):-

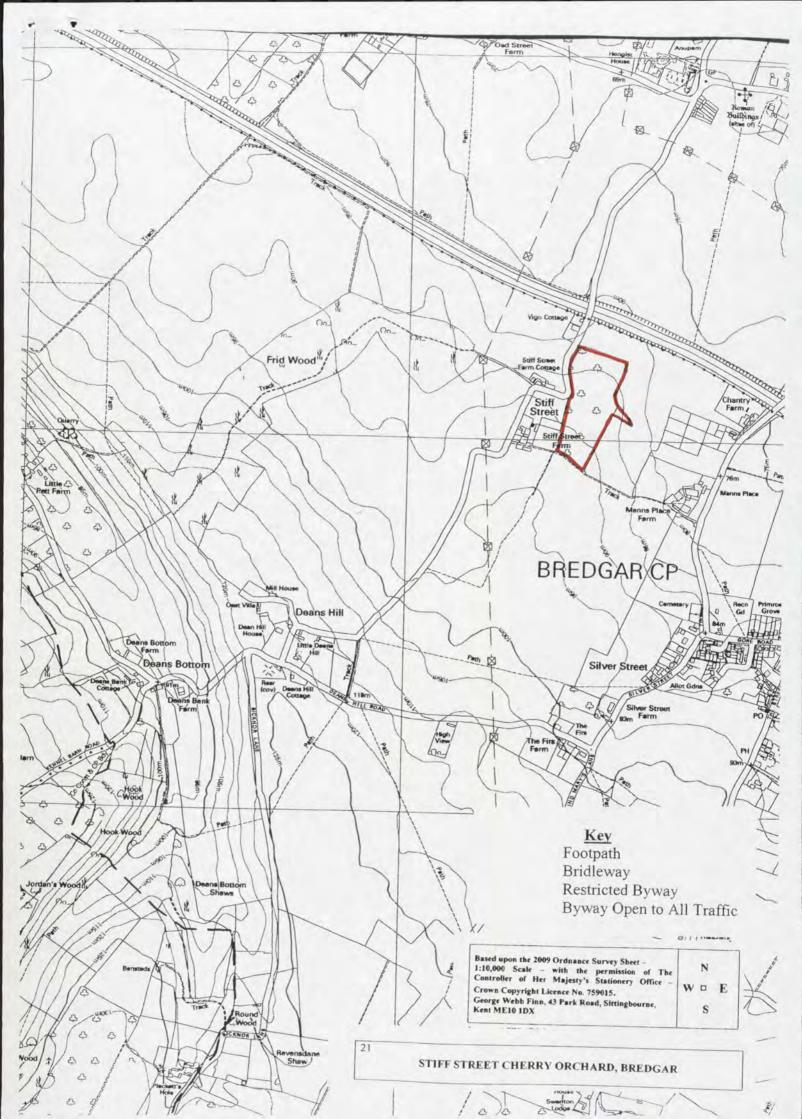
Address: -

Signed (Witness):-

Name (Witness):-

Address:-

(DIRECTOR/CO SECRETARY)
Peter Mair
20 August 2009
A Hinge & Sons Ltd
....
Chris Hildyard



TQ86SE

Deposit of Statement and Plan Highways Act 1980 s.31 (6)

To Kent County Council

We are and have been since 27 May 1968 the owner within the meaning of the above section of the land known as Wrens Farm, Borden, Sittingbourne, Kent more particularly delineated on the plan accompanying this statement and thereon edged red.

The aforementioned land lies in the parish of Borden.

*The ways coloured brown on the said plan have been dedicated as highways with vehicular status.

*The ways coloured green on the said plan have been dedicated as bridleways.

*The ways coloured blue on the said plan have been dedicated as footpaths.

*No other ways over the land have been dedicated as highways.

The deposit shall comprise this statement and accompanying plan.

*Delete as applicable

Signed (Landowner):-

Name:-

Date:

Name (Landowner):-

Address: -

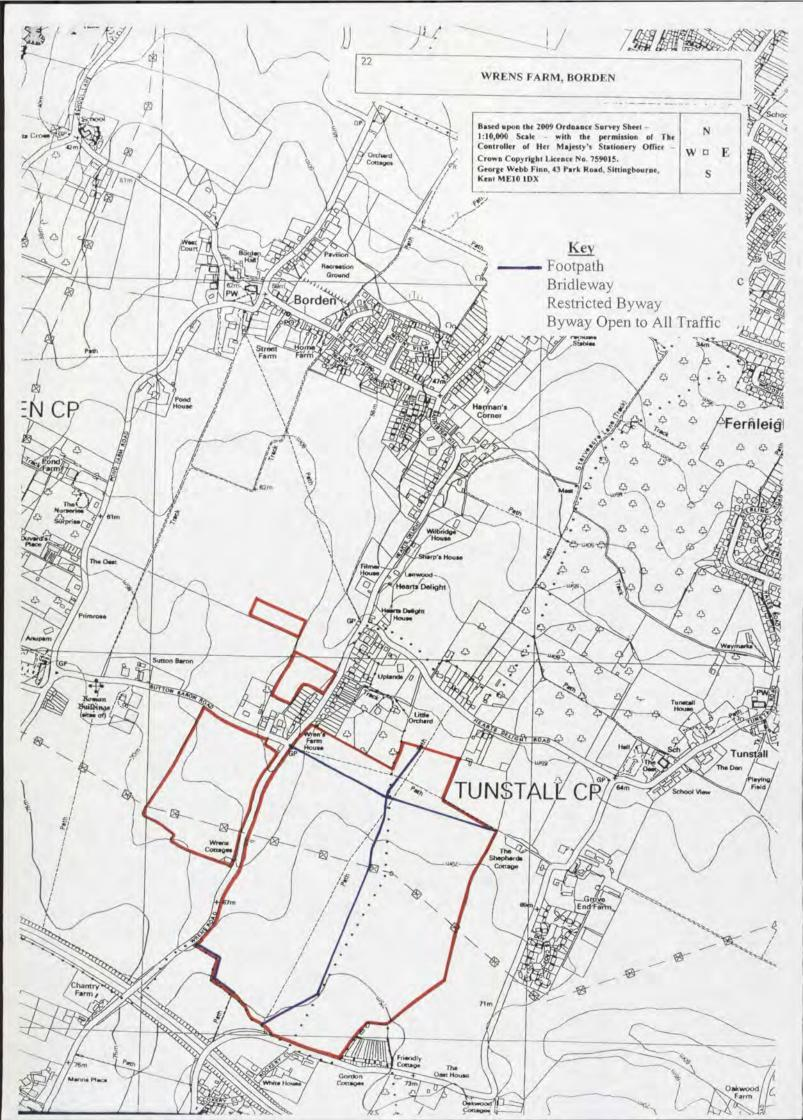
Signed (Witness):-

Name (Witness):-

Address:-



(DIRECTOR/CO SECRETARY)



DEPOSIT OF STATEMENT AND PLAN

TOSGSE

Deposit of Statement and Plan Highways Act 1980 s.31 (6)

To Kent County Council

We are and have been since 31 October 1977 the owner within the meaning of the above section of the land known as Rear of Sharp's House, Borden, Sittingbourne, Kent more particularly delineated on the plan accompanying this statement and thereon edged red.

The aforementioned land lies in the parish of Borden.

*The ways coloured brown on the said plan have been dedicated as highways with vehicular status.

*The ways coloured green on the said plan have been dedicated as bridleways.

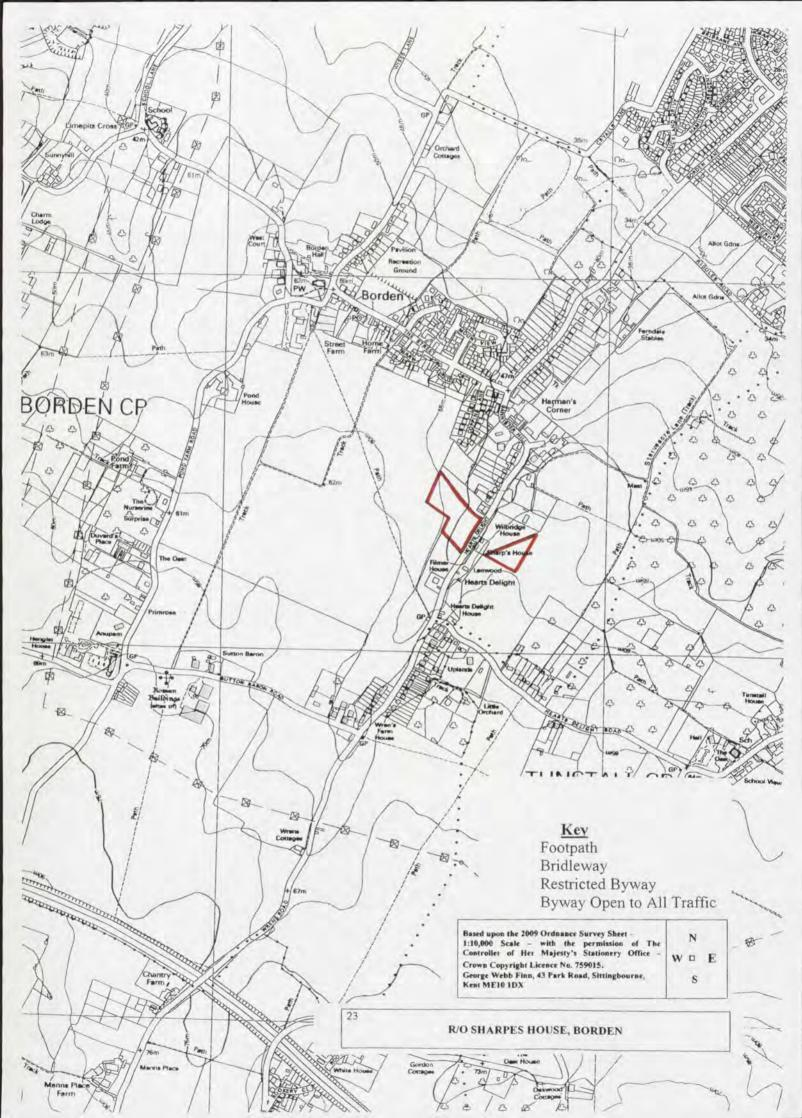
*The ways coloured blue on the said plan have been dedicated as footpaths.

*No other ways over the land have been dedicated as highways.

The deposit shall comprise this statement and accompanying plan.

*Delete as applicable

		1. 1. 1. A.
Signed (Landowner):-		DIRECTOR/CO SECRETARY)
Name:-	Peter Mair 🗸	
Date:	20 August 2009	
Name (Landowner):-	A Hinge & Sons Ltd	
Address: -		
Signed (Witness):-		
Signed (Withess)		
Name (Witness):-	Chris Hildyard	
Address:-		



TREGE

Deposit of Statement and Plan Highways Act 1980 s.31 (6)

To Kent County Council

We are and have been since 27 January 1956 the owner within the meaning of the above section of the land known as Land at Danaway, Borden, Sittingbourne, Kent more particularly delineated on the plan accompanying this statement and thereon edged red.

The aforementioned land lies in the parish of Borden.

*The ways coloured brown on the said plan have been dedicated as highways with vehicular status.

*The ways coloured green on the said plan have been dedicated as bridleways.

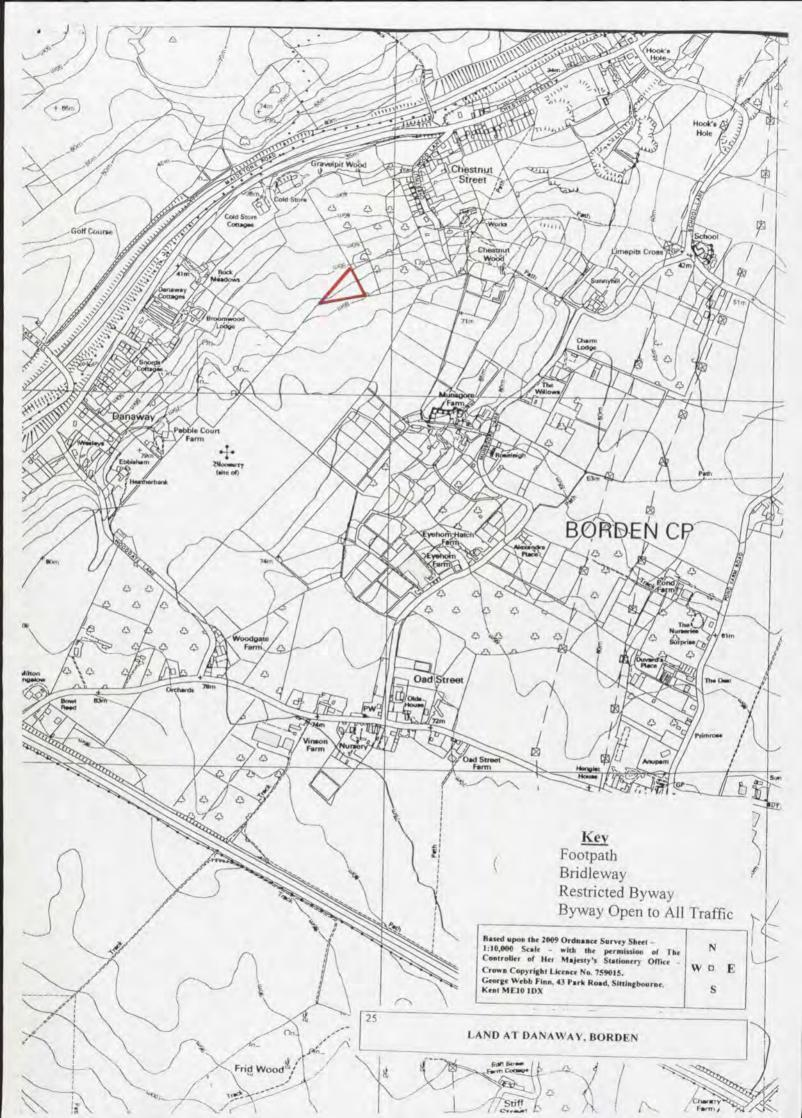
*The ways coloured blue on the said plan have been dedicated as footpaths.

*No other ways over the land have been dedicated as highways.

The deposit shall comprise this statement and accompanying plan.

*Delete as applicable

Signed (Landowner):-.....Image: Controp Secretary)Name:-Peter MairDate:20 August 2009Name (Landowner):-A Hinge & Sons LtdAddress: -....Signed (Witness):-....Name (Witness):-Chris HildyardAddress: -....



Deposit of Statement and Plan Highways Act 1980 s.31 (6)

To Kent County Council

We are and have been since 20 May 1954 the owner within the meaning of the above section of the land known as Danaway Banks, Borden, Sittingbourne, Kent more particularly delineated on the plan accompanying this statement and thereon edged red.

The aforementioned land lies in the parish of Borden.

*The ways coloured brown on the said plan have been dedicated as highways with vehicular status.

*The ways coloured green on the said plan have been dedicated as bridleways.

*The ways coloured blue on the said plan have been dedicated as footpaths.

*No other ways over the land have been dedicated as highways.

The deposit shall comprise this statement and accompanying plan.

*Delete as applicable

Signed (Landowner):-

Name:-

Date:

Name (Landowner):-

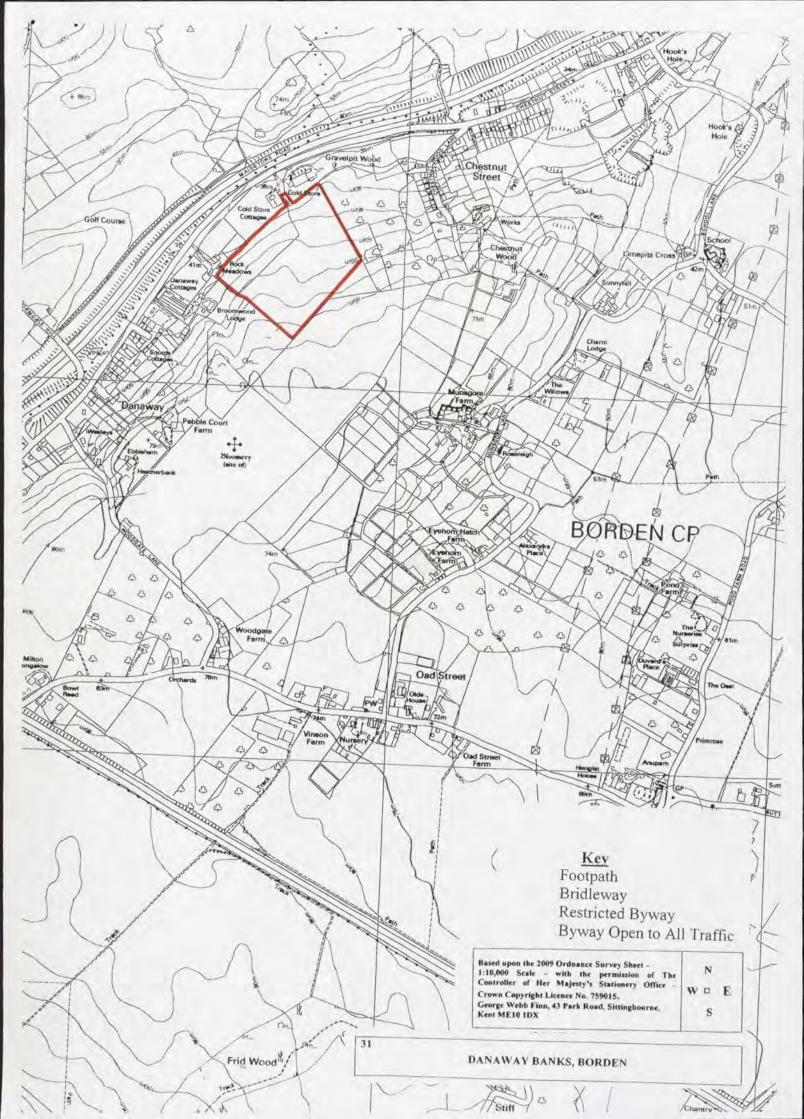
Address: -

Signed (Witness):-

Name (Witness):-

Address:-





Deposit of Statement and Plan Highways Act 1980 s.31 (6)

To Kent County Council

We are and have been since 10 July 1946 the owner within the meaning of the above section of the land known as Washley Hill, Bannister Hill, Borden, Sittingbourne, Kent more particularly delineated on the plan accompanying this statement and thereon edged red.

The aforementioned land lies in the parish of Borden.

*The ways coloured brown on the said plan have been dedicated as highways with vehicular status.

*The ways coloured green on the said plan have been dedicated as bridleways.

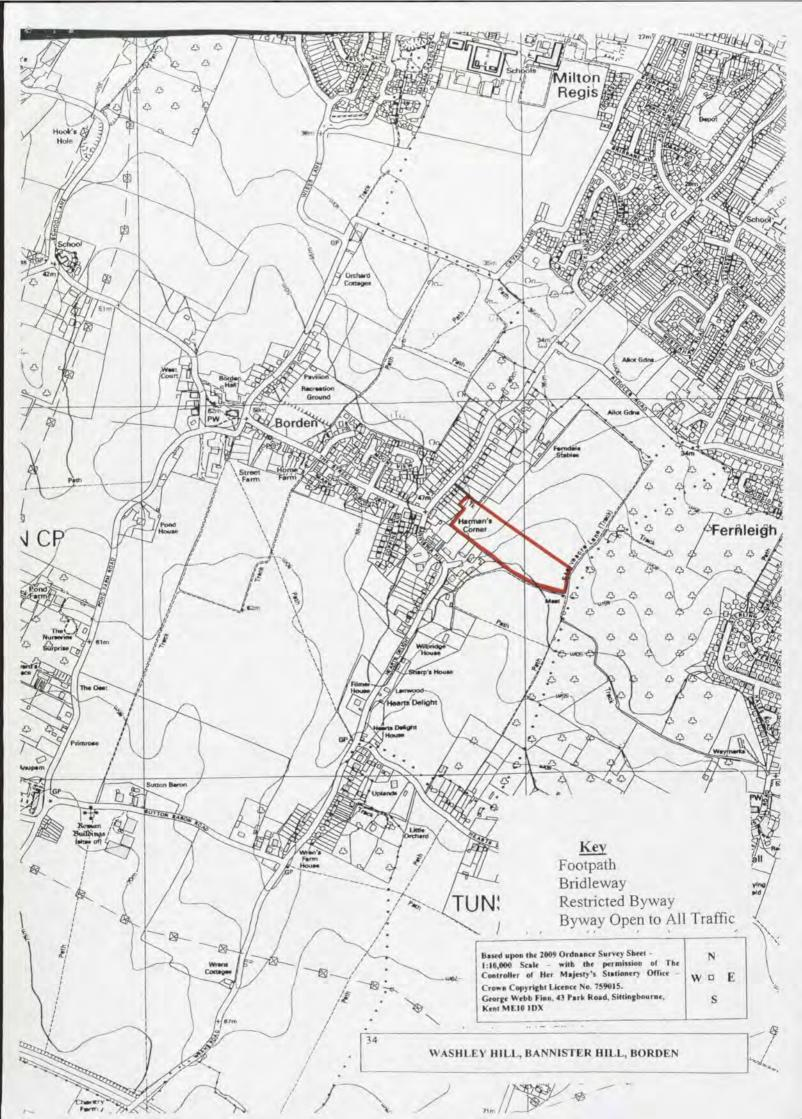
*The ways coloured blue on the said plan have been dedicated as footpaths.

*No other ways over the land have been dedicated as highways.

The deposit shall comprise this statement and accompanying plan.

*Delete as applicable

Signed (Landowner):-		(DIRECTOR/CO SECRETARY)
Name:-	Peter Mair	
Date:	20 August 2009	
Name (Landowner):-	A Hinge & Sons Ltd	
Address: -		
Signed (Witness):-		
Name (Witness):-	Chris Hildyard	
Address:-		



Q86SE

Deposit of Statement and Plan Highways Act 1980 s.31 (6)

To Kent County Council

We are and have been since 14 September 1984 the owner within the meaning of the above section of the land known as Land at Deans Bottom, Bredgar, Sittingbourne, Kent more particularly delineated on the plan accompanying this statement and thereon edged red.

The aforementioned land lies in the parish of Bredgar and Bicknor.

*The ways coloured brown on the said plan have been dedicated as highways with vehicular status.

*The ways coloured green on the said plan have been dedicated as bridleways.

*The ways coloured blue on the said plan have been dedicated as footpaths.

*No other ways over the land have been dedicated as highways.

The deposit shall comprise this statement and accompanying plan.

*Delete as applicable

Signed (Landowner):-

Name:-

Date:

Name (Landowner):-

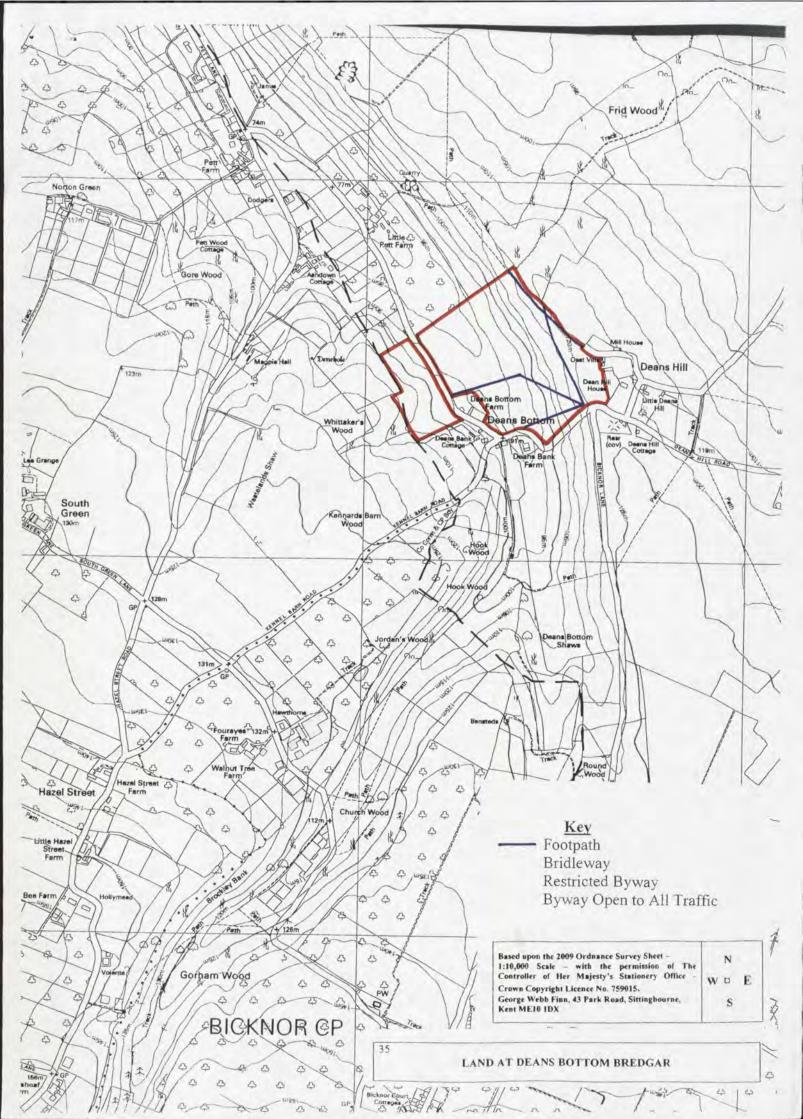
Address: -

Signed (Witness):-

Name (Witness):-

Address:-





Deposit of Statement and Plan Highways Act 1980 s.31 (6)

To Kent County Council

· · · · ·

We are and have been since 8 February 1984 the owner within the meaning of the above section of the land known as Flacks Orchard, Stiff Street, Bredgar, Sittingbourne, Kent more particularly delineated on the plan accompanying this statement and thereon edged red.

The aforementioned land lies in the parish of Borden and Bredgar.

*The ways coloured brown on the said plan have been dedicated as highways with vehicular status.

*The ways coloured green on the said plan have been dedicated as bridleways.

*The ways coloured blue on the said plan have been dedicated as footpaths.

*No other ways over the land have been dedicated as highways.

The deposit shall comprise this statement and accompanying plan.

*Delete as applicable

Signed (Landowner):-

Name:-

Date:

Name (Landowner):-

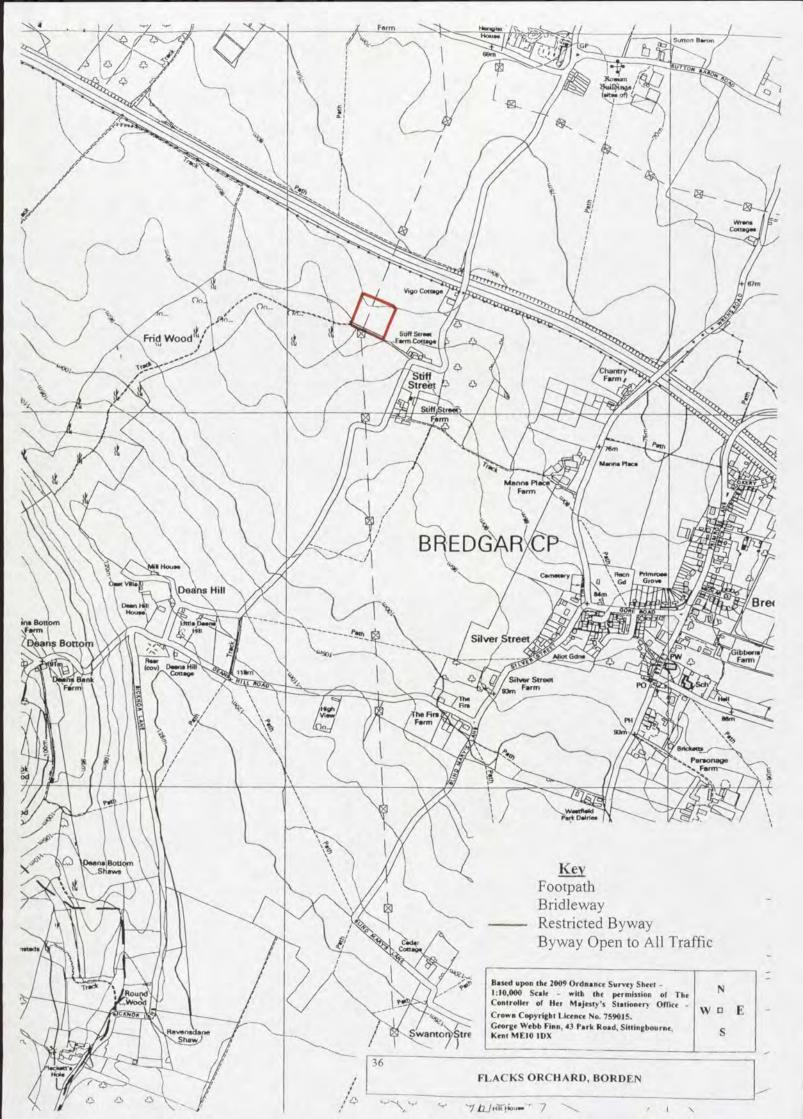
Address: -

Signed (Witness):-

Name (Witness):-

Address:-

.... (DIRECTOR/CO SECRETARY) Peter Mair 20 August 2009 A Hinge & Sons Ltd ... Chris Hildyard



TASGE

Deposit of Statement and Plan Highways Act 1980 s.31 (6)

To Kent County Council

24

We are and have been since 14 June 1985 the owner within the meaning of the above section of the land known as Motorway Field, Bredgar, Sittingbourne, Kent more particularly delineated on the plan accompanying this statement and thereon edged red.

The aforementioned land lies in the parish of Bredgar.

*The ways coloured brown on the said plan have been dedicated as highways with vehicular status.

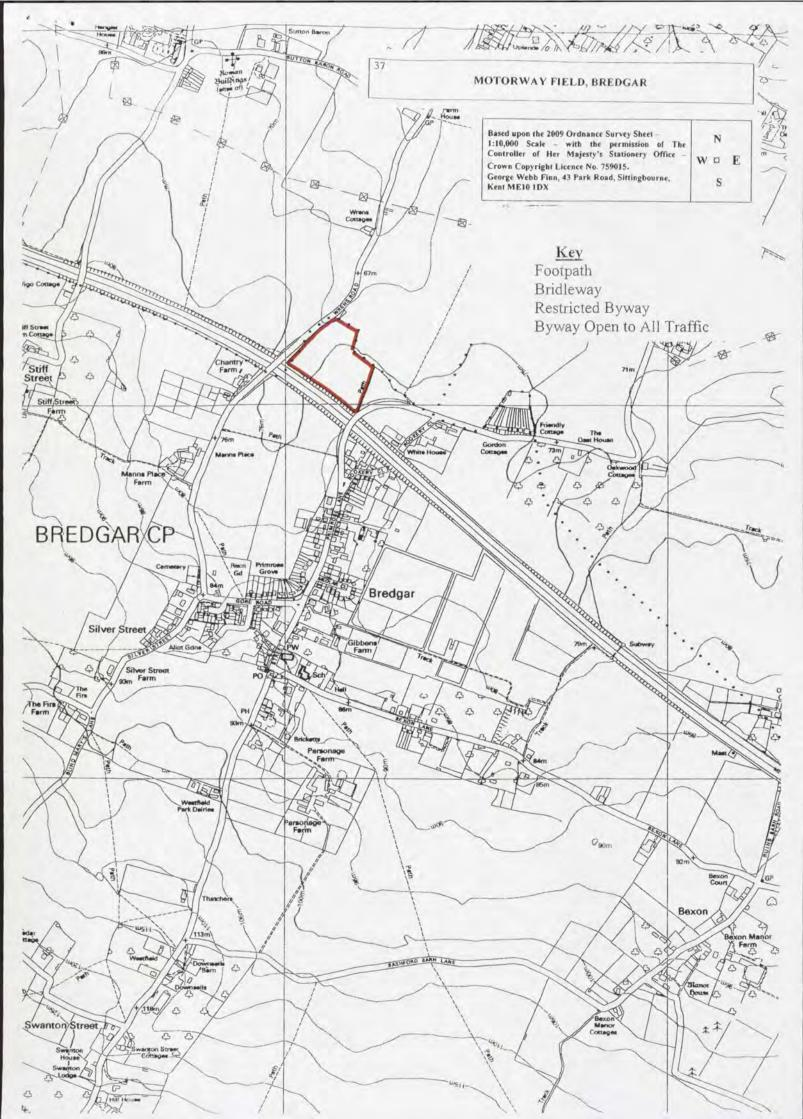
*The ways coloured green on the said plan have been dedicated as bridleways.

*The ways coloured blue on the said plan have been dedicated as footpaths.

*No other ways over the land have been dedicated as highways.

The deposit shall comprise this statement and accompanying plan.

*Delete as applicable Signed (Landowner):- ... (DIRECTOR/CO SECRETARY) Name:- Peter Mair Date: 20 August 2009 Name (Landowner):- A Hinge & Sons Ltd Address: - ... Signed (Witness):- ... Name (Witness):- Chris Hildyard Address:-



TQ86SE

Deposit of Statement and Plan Highways Act 1980 s.31 (6)

To Kent County Council

e . .

We are and have been since 14 September 1982 the owner within the meaning of the above section of the land known as Stiff Street Farm, Bredgar, Sittingbourne, Kent more particularly delineated on the plan accompanying this statement and thereon edged red.

The aforementioned land lies in the parish of Borden and Bredgar.

*The ways coloured brown on the said plan have been dedicated as highways with vehicular status.

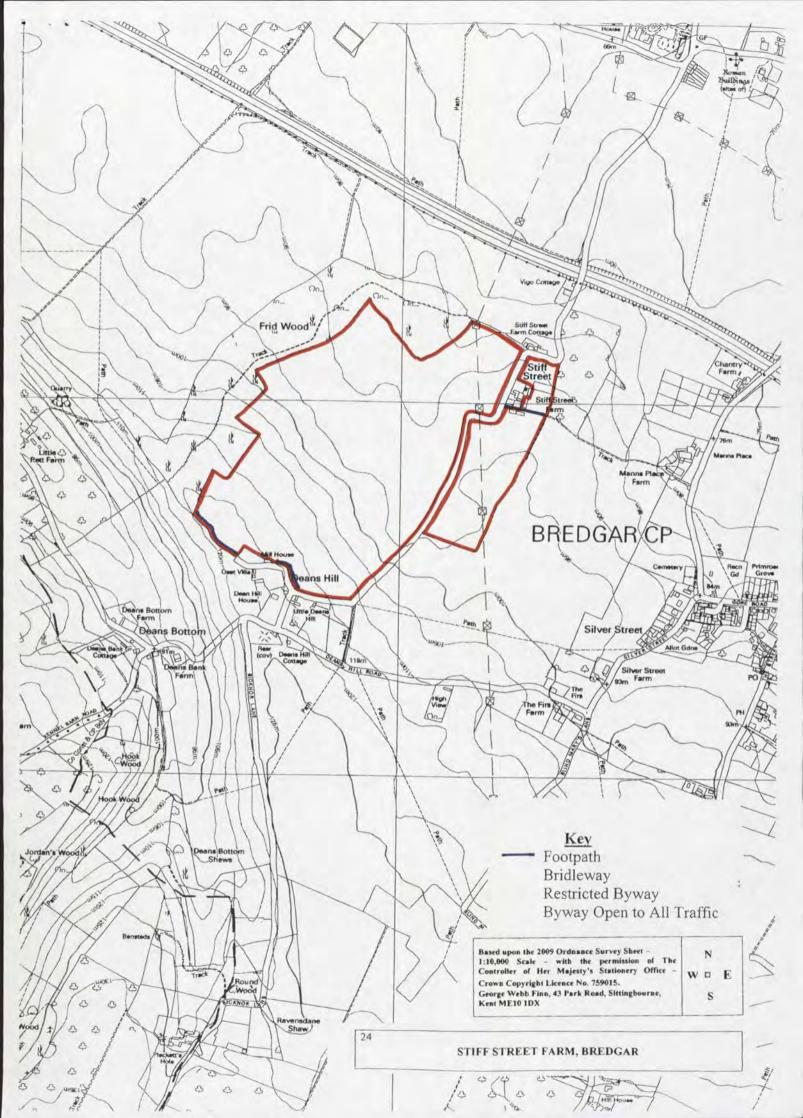
*The ways coloured green on the said plan have been dedicated as bridleways.

*The ways coloured blue on the said plan have been dedicated as footpaths.

*No other ways over the land have been dedicated as highways.

The deposit shall comprise this statement and accompanying plan.

*Delete as applicable Signed (Landowner):- (DIRECTOR/CO SECRETARY) Name:- Peter Mair Date: 20 August 2009 Name (Landowner):- A Hinge & Sons Ltd Address: - Signed (Witness):- Name (Witness):- Chris Hildyard Address:-



TQ865E

Deposit of Statement and Plan Highways Act 1980 s.31 (6)

To Kent County Council

We are and have been since 13 August 1996 the owner within the meaning of the above section of the land known as Land Ex Elms, Bowl Reed, Oad Street, Borden, Sittingbourne, Kent more particularly delineated on the plan accompanying this statement and thereon edged red.

The aforementioned land lies in the parish of Borden.

*The ways coloured brown on the said plan have been dedicated as highways with vehicular status.

*The ways coloured green on the said plan have been dedicated as bridleways.

*The ways coloured blue on the said plan have been dedicated as footpaths.

*No other ways over the land have been dedicated as highways.

The deposit shall comprise this statement and accompanying plan.

*Delete as applicable

Signed (Landowner):-

Name:-

Date:

Name (Landowner):-

Address: -

Signed (Witness):-

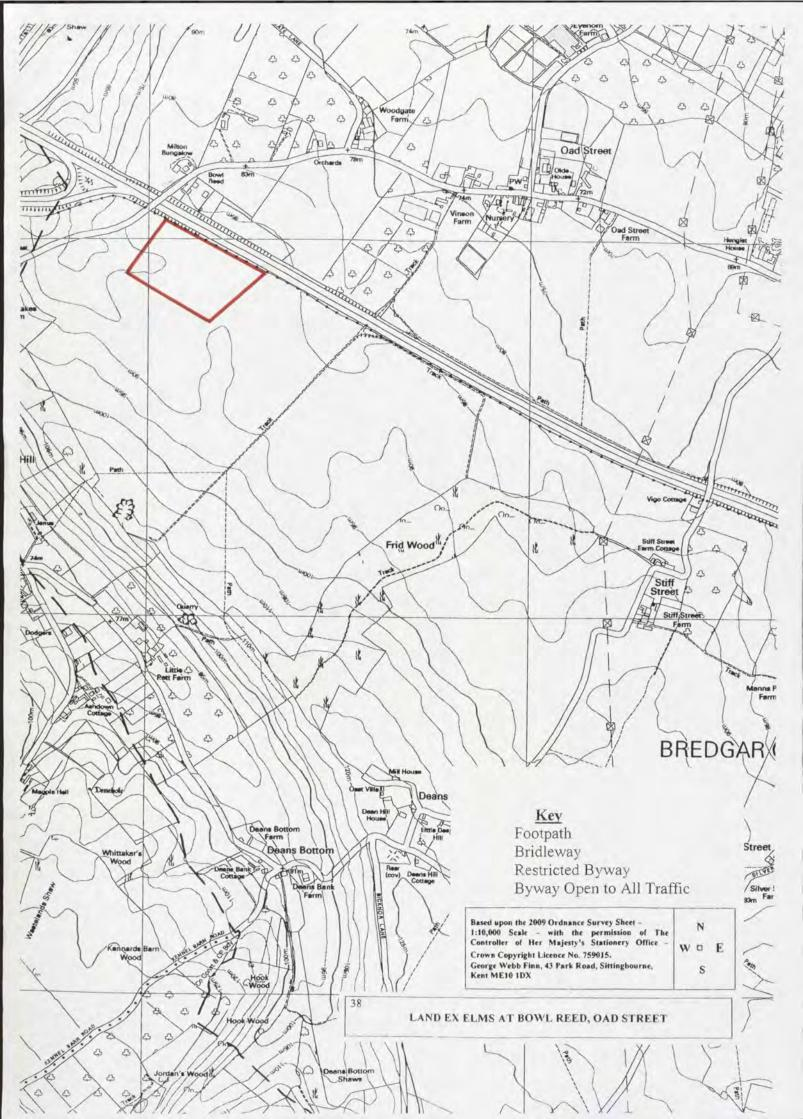
Name (Witness):-

Address:-



Chris Hildyard

(DIRECTOR/CO SECRETARY)



Deposit of Statement and Plan Highways Act 1980 s.31 (6)

To Kent County Council

We are and have been since 22 October 1984 the owner within the meaning of the above section of the land known as Shoregate Lane Orchard, Shoregate Lane, Upchurch, Kent more particularly delineated on the plan accompanying this statement and thereon edged red.

The aforementioned land lies in the parish of Upchurch.

*The ways coloured brown on the said plan have been dedicated as highways with vehicular status.

*The ways coloured green on the said plan have been dedicated as bridleways.

*The ways coloured blue on the said plan have been dedicated as footpaths.

*No other ways over the land have been dedicated as highways.

The deposit shall comprise this statement and accompanying plan.

*Delete as applicable

Signed	(Landowner)	·
Signed	Landowner	1

Name:-

Date:

Name (Landowner):-

Address: -

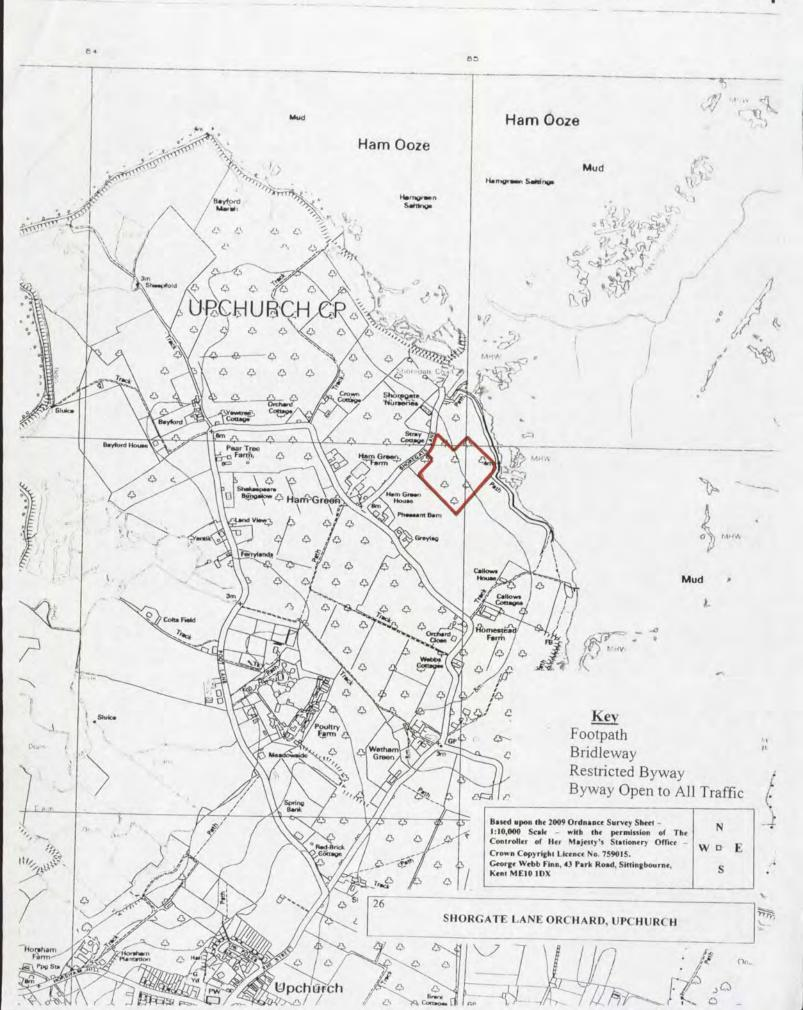
Signed (Witness):-

Name (Witness):-

Address:-



OS Landr



1286NW

Deposit of Statement and Plan Highways Act 1980 s.31 (6)

To Kent County Council

We are and have been since 10 December 1984 the owner within the meaning of the above section of the land known as Two Plots, Ham Green, Upchurch, Kent more particularly delineated on the plan accompanying this statement and thereon edged red.

The aforementioned land lies in the parish of Upchurch.

*The ways coloured brown on the said plan have been dedicated as highways with vehicular status.

*The ways coloured green on the said plan have been dedicated as bridleways.

*The ways coloured blue on the said plan have been dedicated as footpaths.

*No other ways over the land have been dedicated as highways.

The deposit shall comprise this statement and accompanying plan.

*Delete as applicable

Signed (Landowner):-

Name:-

Date:

Name (Landowner):-

Address: -

Signed (Witness):-

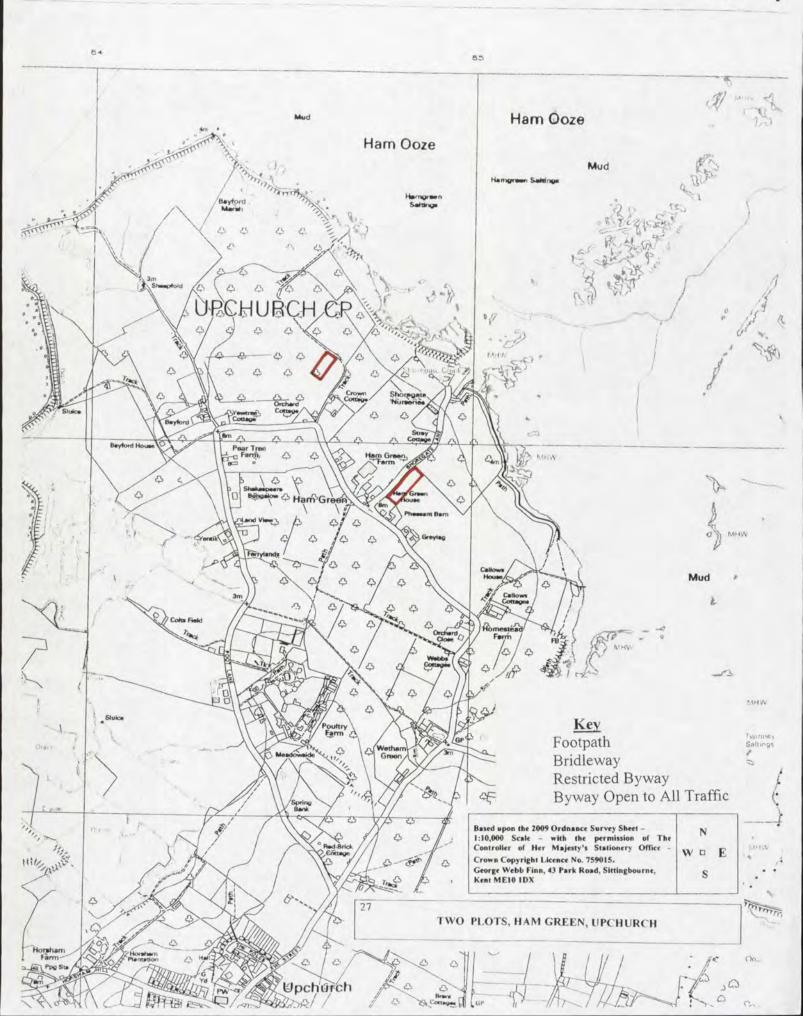
Name (Witness):-

Address:-

Chris Hildyard

(DIRECTOR/CO SECRETARY)

OS Landr



TQ86NW

Deposit of Statement and Plan Highways Act 1980 s.31 (6)

To Kent County Council

1

We are and have been since 9 November 1984 the owner within the meaning of the above section of the land known as Land at Shoregate Lane, Upchurch, Kent more particularly delineated on the plan accompanying this statement and thereon edged red.

The aforementioned land lies in the parish of Upchurch.

*The ways coloured brown on the said plan have been dedicated as highways with vehicular status.

*The ways coloured green on the said plan have been dedicated as bridleways.

*The ways coloured blue on the said plan have been dedicated as footpaths.

*No other ways over the land have been dedicated as highways.

The deposit shall comprise this statement and accompanying plan.

*Delete as applicable

Signed (Landowner):-

Name:-

Date:

Name (Landowner):-

Address: -

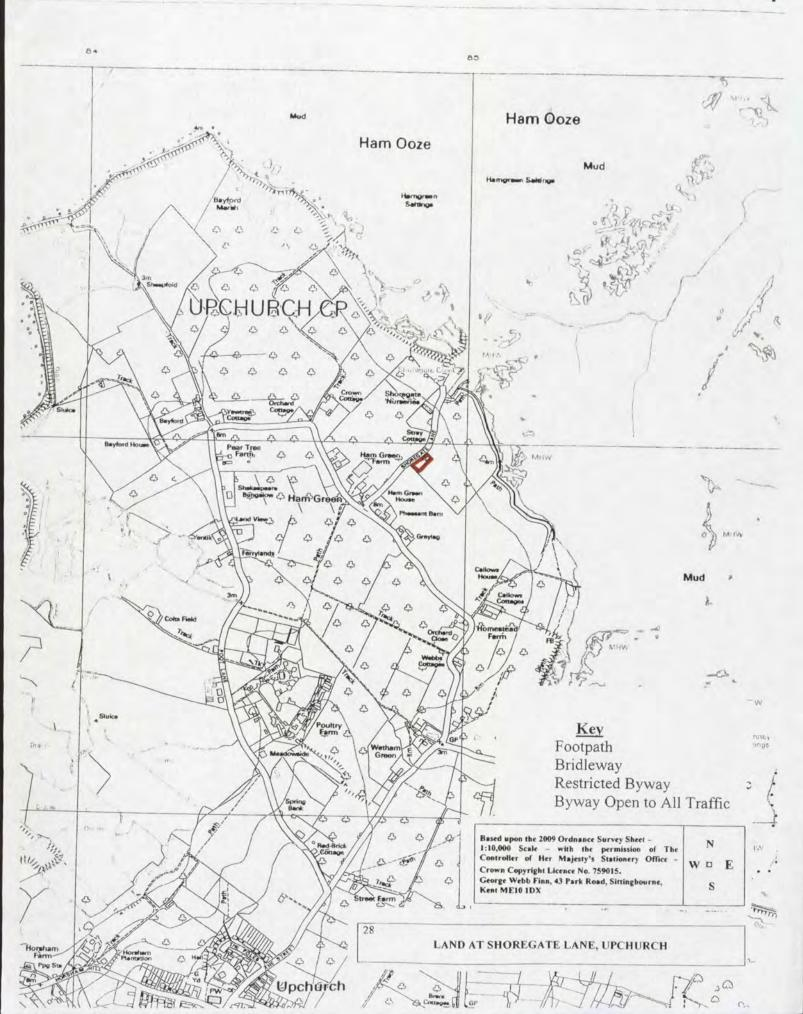
Signed (Witness):-

Name (Witness):-

Address:-

Peter Mair 20 August 2009 A Hinge & Sons Ltd

OS Landr



Deposit of Statement and Plan Highways Act 1980 s.31 (6)

To Kent County Council

We are and have been since 28 April 1960 the owner within the meaning of the above section of the land known as Land Rear of Shakespear House and Ham Green, Upchurch, Kent more particularly delineated on the plan accompanying this statement and thereon edged red.

The aforementioned land lies in the parish of Upchurch.

*The ways coloured brown on the said plan have been dedicated as highways with vehicular status.

*The ways coloured green on the said plan have been dedicated as bridleways.

*The ways coloured blue on the said plan have been dedicated as footpaths.

*No other ways over the land have been dedicated as highways.

The deposit shall comprise this statement and accompanying plan.

*Delete as applicable

Signed (Landowner):-

Name:-

Date:

Name (Landowner):-

Address: -

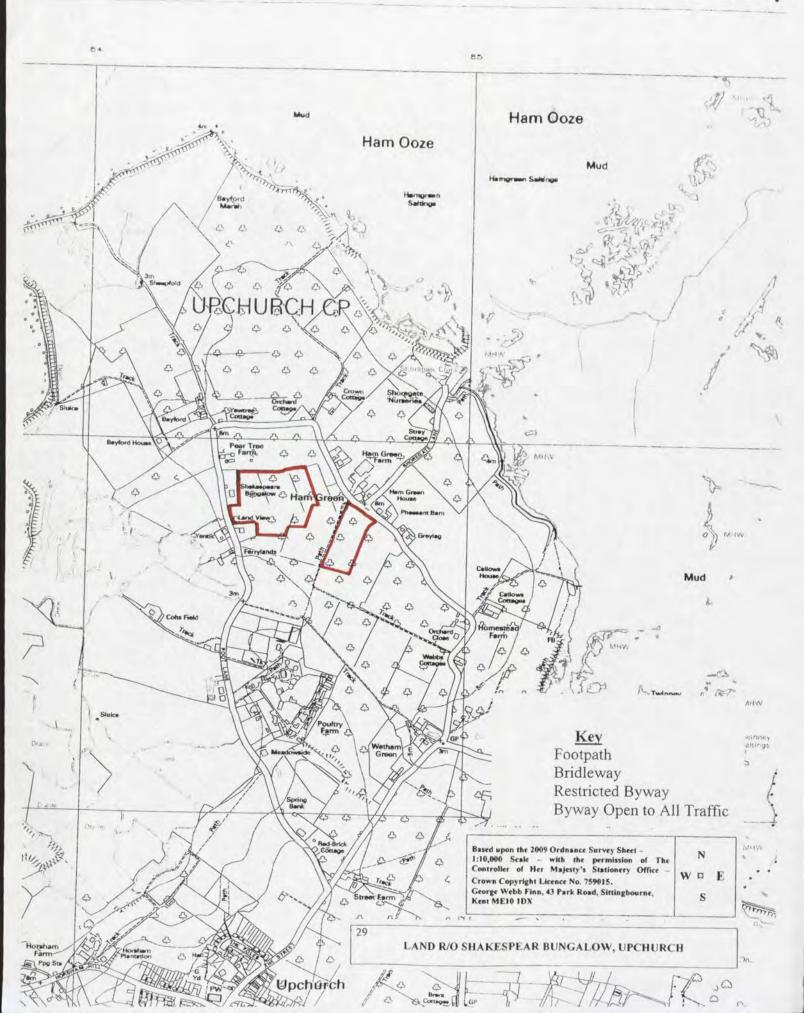
Signed (Witness):-

Name (Witness):-

Address:-

Chris Hildyard

OS Landr



DEPOSIT OF STATEMENT AND PLAN

Deposit of Statement and Plan Highways Act 1980 s.31 (6)

To Kent County Council

We are and have been since 16 June 1952 the owner within the meaning of the above section of the land known as Greylag, Upchurch, Kent more particularly delineated on the plan accompanying this statement and thereon edged red.

The aforementioned land lies in the parish of Upchurch.

*The ways coloured brown on the said plan have been dedicated as highways with vehicular status.

*The ways coloured green on the said plan have been dedicated as bridleways.

*The ways coloured blue on the said plan have been dedicated as footpaths.

*No other ways over the land have been dedicated as highways.

The deposit shall comprise this statement and accompanying plan.

*Delete as applicable

Signed (Landowner):-

Name:-

Date:

Name (Landowner):-

Address: -

Signed (Witness):-

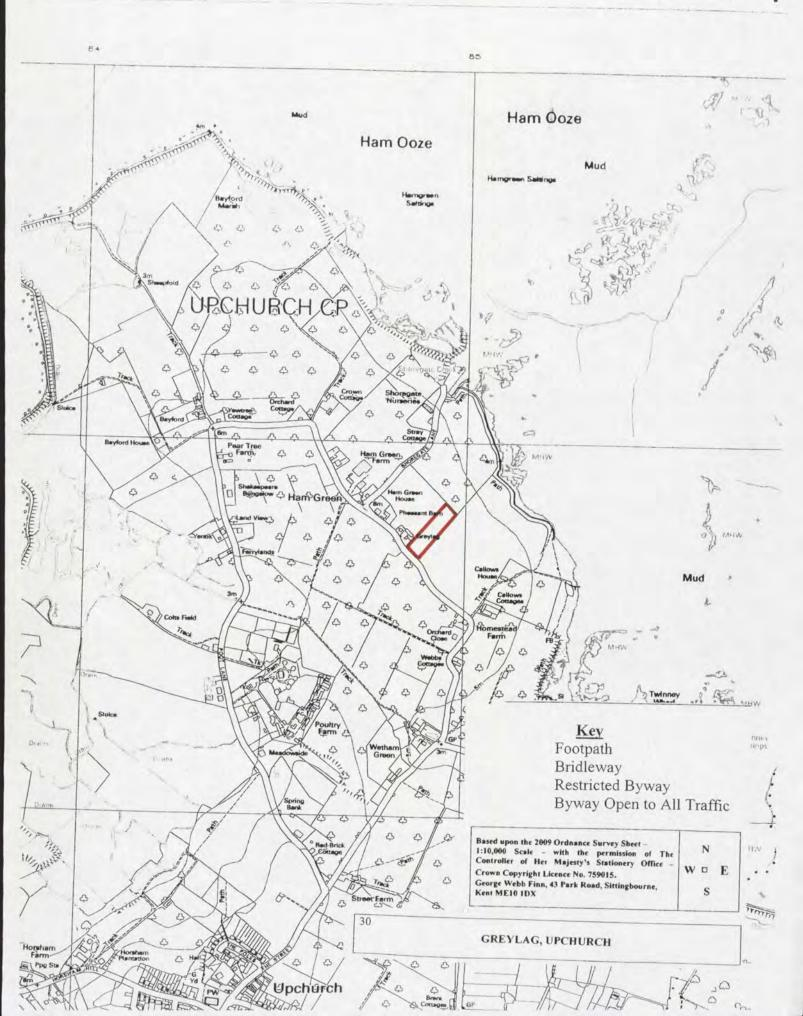
Name (Witness):-

Address:-

Chris Hildyard

30

OS Landp



DEPOSIT OF STATEMENT AND PLAN

Deposit of Statement and Plan Highways Act 1980 s.31 (6)

To Kent County Council

We are and have been since 24 February 1949 the owner within the meaning of the above section of the land known as Ham Green Farm, Bayford House, and Marshes, Land at Callows and Wetham Green, Upchurch, Kent more particularly delineated on the plan accompanying this statement and thereon edged red.

The aforementioned land lies in the parish of Upchurch.

*The ways coloured brown on the said plan have been dedicated as highways with vehicular status.

*The ways coloured green on the said plan have been dedicated as bridleways.

*The ways coloured blue on the said plan have been dedicated as footpaths.

*No other ways over the land have been dedicated as highways.

The deposit shall comprise this statement and accompanying plan.

*Delete as applicable

C' 1	(T 1)	
Signed	(Landowner)	-:-

Name:-

Date:

Name (Landowner):-

Address: -

Signed (Witness):-

Name (Witness):-

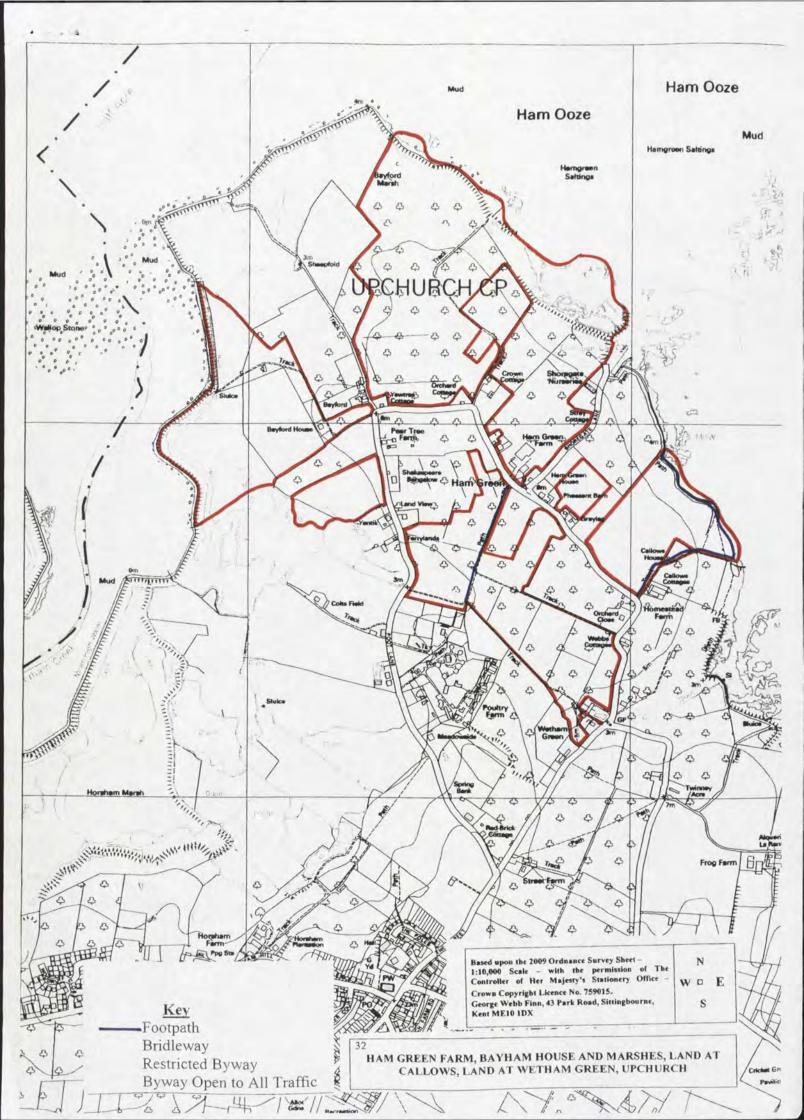
Address:-





A Hinge & Sons Ltd

Chris Hildyard



DEPOSIT OF STATEMENT AND PLAN

Deposit of Statement and Plan Highways Act 1980 s.31 (6)

To Kent County Council

We are and have been since 20 June 1956 the owner within the meaning of the above section of the land known as Land at Shoregate, Shoregate Lane, Upchurch, Kent more particularly delineated on the plan accompanying this statement and thereon edged red.

The aforementioned land lies in the parish of Upchurch.

*The ways coloured brown on the said plan have been dedicated as highways with vehicular status.

*The ways coloured green on the said plan have been dedicated as bridleways.

*The ways coloured blue on the said plan have been dedicated as footpaths.

*No other ways over the land have been dedicated as highways.

The deposit shall comprise this statement and accompanying plan.

*Delete as applicable

Signed (Landowner):-

Name:-

Date:

Name (Landowner):-

Address: -

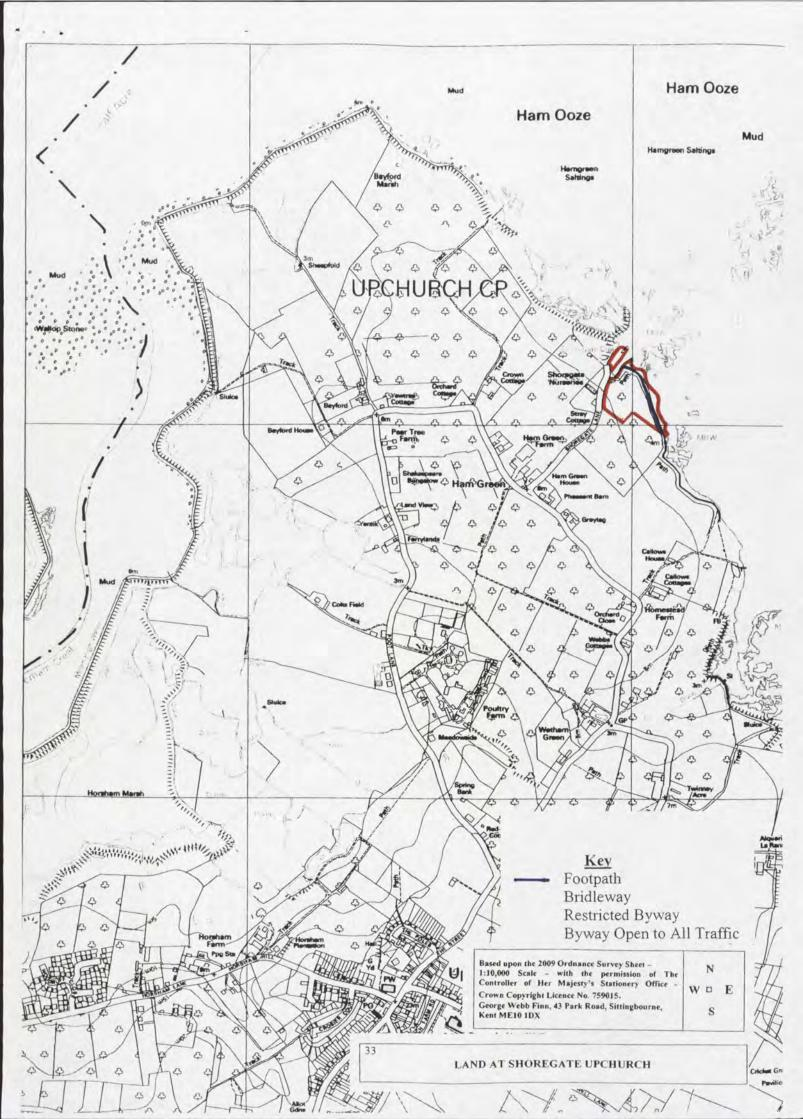
Signed (Witness):-

Name (Witness):-

Address:-

	. (DIRECTOR/CO SECRETARY)
Peter Mair	
20 August 2009	
A Hinge & Sons Ltd	
Chris Hildyard	

33



Application Form

Form CA16

Application Form for deposits under section 31(6) of the Highways Act 1980 and section 15A(1) of the Commons Act 2006

Please read the following guidance carefully before completing this form

1. Further guidance relating to completion of this form is available from <u>http://www.defra.gov.uk/rural/protected/greens/</u>.

Please refer to these separate notes when completing this form.

2. Parts A and F must be completed in all cases.

3. The form **must** be signed and dated by, or by a duly authorised representative of, **every** owner of land to which the application relates who is an individual, and by the secretary or some other duly authorised officer of every owner of land to which the application relates which is a body corporate or an unincorporated association.

4. In the case of land in joint ownership **all** the joint owners must complete paragraphs 2 and 3 of Part A and complete and sign the application in Part F, unless a duly authorised representative completes and signs the form on behalf of all of the owners of the land. Paragraph 3 should be completed in full to clearly explain the capacity of each applicant e.g. trustee, landowner's managing agent, executor.

5. 'Owner' is defined in section 61(3) of the Commons Act 2006 and section 31(7) of the Highways Act 1980 and means, broadly, a legal owner of the freehold interest in the land. 6. Where the application relates to more than one parcel of land, a description of **each** parcel should be included in Paragraph 4 of Part A and the remainder of the form should be completed to clearly identify which statement and/or declaration relates to which parcel of land. This may require the insertion of additional wording. See separate notes for further guidance. Multiple parcels of land should be clearly identified by coloured edging on any accompanying map.

7. Where a statement or declaration requires reference to colouring shown on an accompanying map or previously lodged map, the colouring must be clearly specified and must match that shown on the relevant map. For example, if a footpath is specified in a Part C declaration as shown coloured brown, the accompanying map or previously deposited map referred to must reflect that colouring.

8. An application **must** be accompanied by an ordnance map, or (in respect of declarations under Part C or statements under Part D of this form) refer to a map previously deposited in accordance with the Commons (Registration of Town or Village Greens) and Dedicated Highways (Landowner Statements and Declaration) (England) Regulations 2013 or (if deposited before 1st October 2013) in accordance with section 31(6) of the Highways Act 1980. Any accompanying map must be an ordnance map at a scale of not less than 1:10,560 showing the boundary of the land to which the application relates in coloured edging.

9. An application must be accompanied by the requisite fee.

10. 'Appropriate authority' means (a) in relation to a map or statement deposited or declaration lodged under section 31(6) of that Act, an appropriate council (as defined in section 31(7) of the Highways Act 1980); and (b) in relation to a statement and map deposited under section 15A(1) of the 2006 Act, a commons registration authority (defined in section 4 of the Commons Act 2006 and section 2 of the Commons Registration Act 1965). In practice, the appropriate council and commons registration authority will usually be the same body.

PART A:

Information relating to the applicant and land to which the application relates (all applicants must complete this Part)

1. Name of appropriate authority to which the application is addressed:

Kent County Council

2. Name and full address (including postcode) of applicant:

A Hinge & Sons Ltd Farm Office, Oad Street, Borden, Sittingbourne, Kent ME9 8JP

3. Status of applicant (tick relevant box or boxes):

l am

(a) **X** the owner of the land(s) described in paragraph 4.

(b) I making this application and the statements/declarations it contains on

behalf of [insert name of owner] who is the owner of the

land(s) described in paragraph 4 and in my capacity as [insert details]

4. Insert description of the land(s) to which the application relates (**including full address and postcode**):

Parts of Home, Street, Wren's, Vinson, Woodgate, Stiff Street, Firs, Deans Bottom, Danaway, Dairy & Grove Farms, Borden, Bobbing & Bredgar, Sittingbourne. Rumstead Court Farm, Hucking, Maidstone. Ham Green Farm, Upchurch, Sittingbourne. All as detailed on the 38 no. Deposit Statements dated 20 August 2009.

5. Ordnance Survey six-figure grid reference(s) of a point within the area of land(s) to which the application relates (if known):

See Plans attached to the 38 no. Deposit Statements dated 20 August 2009.

6. This deposit comprises the following statement(s) and/or declarations (tick all that apply):

-X Part B (Highways Statement)

X Part C (Highways Declaration)

-X Part D (Landowner Statement)

PART B: Statement under section 31(6) of the Highways Act 1980

A Hinge & Sons Ltd is the owner of the land described in paragraph 4 of Part A of this form and shown edged in red on the maps accompanying the 38 no. Statements dated 20 August 2009.

(delete wording in square brackets as appropriate and/or insert information as required)

Ways shown brown on the accompanying maps are restricted byways.

Ways shown green on the accompanying maps are public bridleways.

Ways shown blue on the accompanying maps are public footpaths.

Byways open to all traffic None.

No ways over the land edged in red on the plans attached to the 38 no. Deposit Statements dated 20 August 2009 have been dedicated as highways

PART C: Declaration under section 31(6) of the Highways Act 1980

1. A Hinge & Sons Ltd is the owner of the land described in paragraph 4 of Part A of this form and shown edged in red on the maps lodged with Kent County Council on Twentieth day of August 2009.

2. On the **Twentieth day of August 2009 A Hinge & Sons Ltd** deposited with **Kent County Council**, being the appropriate council, **38 no. statements** accompanied by a maps showing **A Hinge & Sons'** property edged in red which stated that:

ways dedicated to byways open to all traffic - None,

the ways shown **brown** on those maps had been dedicated as **restricted byways**, the ways shown **green** on those maps had been dedicated as **bridleways**, the ways shown **blue** on that maps had been dedicated as **footpaths**, ways dedicated as highways **None**.

[3_On the
[l/my/[insert name of owner's] predecessor in
title[[insert name]] deposited
with[insert name] Council, being the
appropriate
council, a declaration dated [insert day, month, year],
stating that no additional ways tother than those marked in the appropriate colour on
the map accompanying that declaration] had been dedicated as [byways open to all
traffic] [restricted byways] [bridleways] [footpaths] since the deposit of the
statement referred to in paragraph 2 above.]

4. No additional ways have been dedicated over the land edged in red on the maps since the statement deposited on **20 August 2009** referred to in paragraph 2 above other than those highways with vehicular access, bridleways and footpaths and at the present time **A Hinge & Sons Ltd** has no intention of dedicating any more public rights of way over the property.

PART D:		
Statement under section 15A(1) of the Commons Act 2006		
[I,[insert name of owner] am/is] the owner of the		
land described in paragraph 4 of Part A of this form and shown edged		
in [insert colouring] on the map [accompanying this statement/		
deposited with [insert name] Council		
on [insert day, month, year]].		
[I/[insert name of owner]] [wish/wishes] to		
bring to an end any period during which persons may have indulged as of right in		
lawful sports and pastimes on the whole or any part of the land shown edged		
in [insert colouring] on the [accompanying map/map referenced		
above].		
(delete wording in square brackets as appropriate and/or insert information as required)		

PART E: Additional information relevant to the application


(insert any additional information relevant to the application)

PART F: Statement of Truth (all applicants must complete this Part)

WARNING: If you dishonestly enter information or make a statement that you know is, or might be, untrue or misleading, and intend by doing so to make a gain for yourself or another person, or to cause loss or the risk of loss to another person, you may commit the offence of fraud under section 1 of the Fraud Act 2006, the maximum penalty for which is 10 years' imprisonment or an unlimited fine, or both.

I BELIEVE THAT THE FACTS AND MATTERS CONTAINED IN THIS FORM ARE TRUE

Signature (of the person making the statement of truth):



Print full name: Peter John Mair Director of A Hinge & Sons Ltd

Date: 14 November 2018

You should keep a copy of the completed form