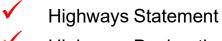
KENT COUNTY COUNCIL REGISTER OF DEPOSITS



KCC Reference number: 27/23



Highways Declaration

Date Deposit application received: 06/10/2023

Date on which any Highways Declaration expires: 26/10/2043

.....

Details of the land:

Districts	Ashford; Canterbury
Parishes	Crundale; Petham, Waltham
Address & postcode of buildings on land parcels	Land at Sole Street Farm and Buckholt Farm comprising: Part of Sole Street Farm, Sole Street, Crundale, Kent, CT4 7ET; Land lying to the south of Sole Street Farm, Sole Street, Crundale, Kent, CT4 7ET; Land on the west side of Richdove Road and land on the east and west sides of Penny Pot Lane, Crundale, Kent, CT4 7ET; Land at Buckholt Farm, Anvil Green, Canterbury, Kent, CT4 7EU.
Nearest town/city	Crundale; Waltham
OS 6-figure grid reference	TR 097 488; TR 105 498

KCC Contact: Definitive Map Officer

Tel: 03000 41 71 71

Email: prow@kent.gov.uk

SCHEDULE 1 Regulation 2(2)(a)

Application Form

Form CA16

Application Form for deposits under section 31(6) of the Highways Act 1980 and section15A(1) of the Commons Act 2006

Please read the following guidance carefully before completing this form

I. Guidance relating to completion of this form is available from <u>https://www.gov.uk/town-and-</u><u>village-greens-how-to-register</u>. Please refer to these separate notes when completing this form.

2. Parts A and F must be completed in all cases.

3. The form must be signed and dated by, or by a duly authorised representative of, every owner of land towhich the application relates who is an individual, and by the secretary or some other duly authorised officer of every owner of land to which the application relates which is a body corporate or an unincorporated association.

4. In the case of land in joint ownership all the joint owners must complete paragraphs 2 and 3 of Part Aand complete and sign the application in Part F, unless a duly authorised representative completes and signs the form on behalf of all of the owners of the land. Paragraph 3 should be completed in full to clearly explain the capacity of each applicant e.g. trustee, landowner's managing agent, executor.

5. 'Owner' is defined in section 61(3) of the Commons Act 2006 and section 31(7) of the Highways Act1980 and means, broadly, a legal owner of the freehold interest in the land.

6. Where the application relates to more than one parcel of land, a description of each parcel should beincluded in Paragraph 4 of Part A and the remainder of the form should be completed to clearly identifywhich statement and/or declaration relates to which parcel of land. This may require the insertion of additional wording. See separate notes for further guidance. Multiple parcels of land should be clearly identified by coloured edging on any accompanying map.

7. Where a statement or declaration requires reference to colouring shown on an accompanying map or previously lodged map, the colouring must be clearly specified and must match that shown on the relevantmap. For example, if a footpath is specified in a Part C declaration as shown coloured brown, the accompanying map or previously deposited map referred to must reflect that colouring.

8. An application must be accompanied by an ordnance map, or (in respect of declarations under Part C or statements under Part D of this form) refer to a map previously deposited in accordance with the Commons (Registration of Town or Village Greens) and Dedicated Highways (Landowner Statements andDeclaration) (England) Regulations 2013 or (if deposited before 1st October 2013) in accordance with section 31(6) of the Highways Act 1980. Any accompanying map must be an ordnance map at a scale of not less than 1:10,560 showing the boundary of the land to which the application relates in coloured edging.

9. An application must be accompanied by the requisite fee – please ask the appropriate authority fordetails.

10. 'Appropriate authority' means (a) in relation to a map or statement deposited or declaration lodgedunder section 31(6) of that Act, an appropriate council (as defined in section 31(7) of the Highways Act1980); and (b) in relation to a statement and map deposited under section 15A(1) of the 2006 Act, a commons registration authority (defined in section 4 of the Commons Act 2006 and section 2 of the Commons Registration Act 1965). In practice, the appropriate council and commons registration authority will usually be the same body.

PART A: Information relating to the applicant and land to which the application relates (all applicants must complete this Part)	
1. Name of appropriate authority to which the application is addressed:	
Kent County Council	
2. Name and full address (including postcode) of applicant:	
Esther Goodhew of Lambert and Foster, 77 Commercial Road, Paddock Wood TN12 6DS	
3. Status of applicant (tick relevant box or boxes):	
I am (a) the owner of the land(s) described in paragraph 4. (b) X making this application and the statements/declarations it contains on behalf of Robert Maylam who is the owner of the lands described in paragraph 4 and in my capacity as Agent	
4. Insert description of the land(s) to which the application relates (including full address and postcode):	
 Land at Sole Street Farm and Buckholt Farm comprising the following parcels: Part of Sole Street Farm, Sole Street, Crundale, Canterbury, Kent CT4 7ET Land lying to the south of Sole Street Farm, Sole Street, Crundale, Canterbury, Kent CT4 7ET Land on the west side of Richdove Road and land on the east and west sides of Penny Pot Lane, Crundale CT4 7EU Land at Buckholt Farm, Anvil Green, Canterbury Kent CT4 7EU 	
5. Ordnance Survey six-figure grid reference(s) of a point within the area of land(s) to which the application relates (if known):	
 TR100488 TR100494 TR101494 TR109498 	
6. This deposit comprises the following statement(s) and/or declarations:	
Parts A, B, E and F	

PART B: Statement under section 31(6) of the Highways Act 1980

Robert Maylam is the owner of the land described in paragraph 4 of Part A of this form and shown edged in red on the map accompanying this statement.

Ways shown coloured purple on the accompanying map are public footpaths

Ways shown coloured green on the accompanying map are public bridleways

No other ways over the land shown edged in red on the accompanying map have been dedicated as highways.

PART E: Additional information relevant to the application

The relation to the Land at Buckholt Farm, Anvil Green, Canterbury Kent CT4 7EU, the land edged red within the wider red outline is **not** included in the application.

PART F: Statement of Truth (all applicants must complete this Part)

WARNING: If you dishonestly enter information or make a statement that you know is, or might be,untrue or misleading, and intend by doing so to make a gain for yourself or another person, or to cause loss or the risk of loss to another person, you may commit the offence of fraud under section 1 of the Fraud Act 2006, the maximum penalty for which is 10 years' imprisonment or an unlimited fine, or both.

I BELIEVE THAT THE FACTS AND MATTERS CONTAINED IN THIS FORM ARE TRUE

Signature (of the person making the statement of truth):

Print full name: ESTHER GOODHEW

Date: 3/10/2023

You should keep a copy of the completed form

Data Protection Act 1998 - Fair Processing Notice

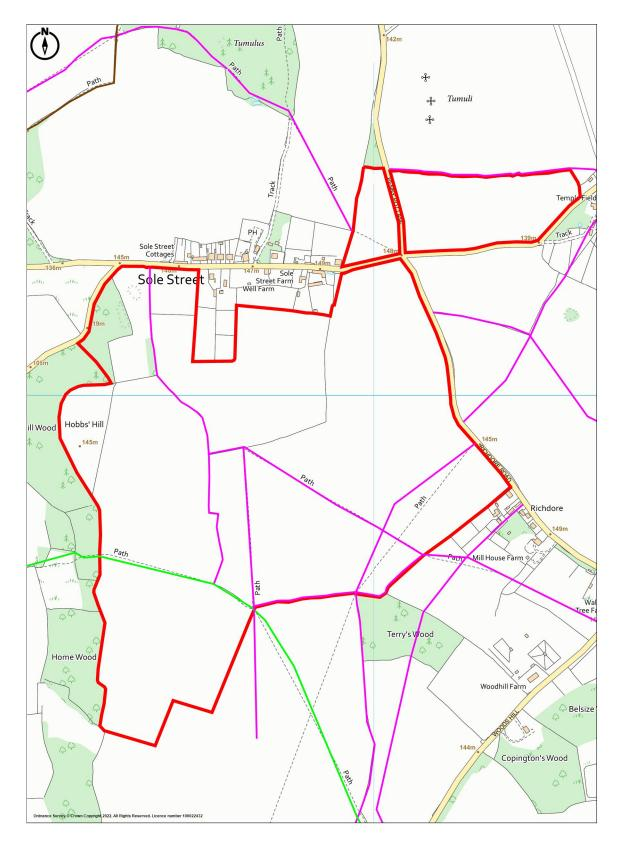
The purpose of this Fair Processing Notice is to inform you of the use that will be made of your personaldata, as required by the Data Protection Act 1998.

The appropriate authority (see explanation of definition in above guidance notes) in England is the datacontroller in respect of any personal data that you provide when you complete this form.

The information that you provide will be used by the appropriate authority in its duties to process applications to deposit statements, maps and declarations under section 31(6) the Highways Act 1980 and statements under section 15A(1) of the Commons Act 2006. The information you provide will also be usedby the appropriate authority in its duty to update the registers in which details of such deposits are recordedunder the Dedicated Highways (Registers under Section 31A of the Highways Act 1980) (England) Regulations 2007 and the Commons (Registration of Town or Village Greens) and Dedicated Highways (Landowner Statements and Declarations) (England) Regulations 2013.

The appropriate authority is required by the legislation above to maintain a register which holds information provided in this form, which can be inspected online or in person by members of the public onrequest. It may also be required to release information, including personal data and commercial information, on request under the Environmental Information Regulations 2004 or the Freedom of Information Act 2000. However, the appropriate authority will not permit any unwarranted breach of

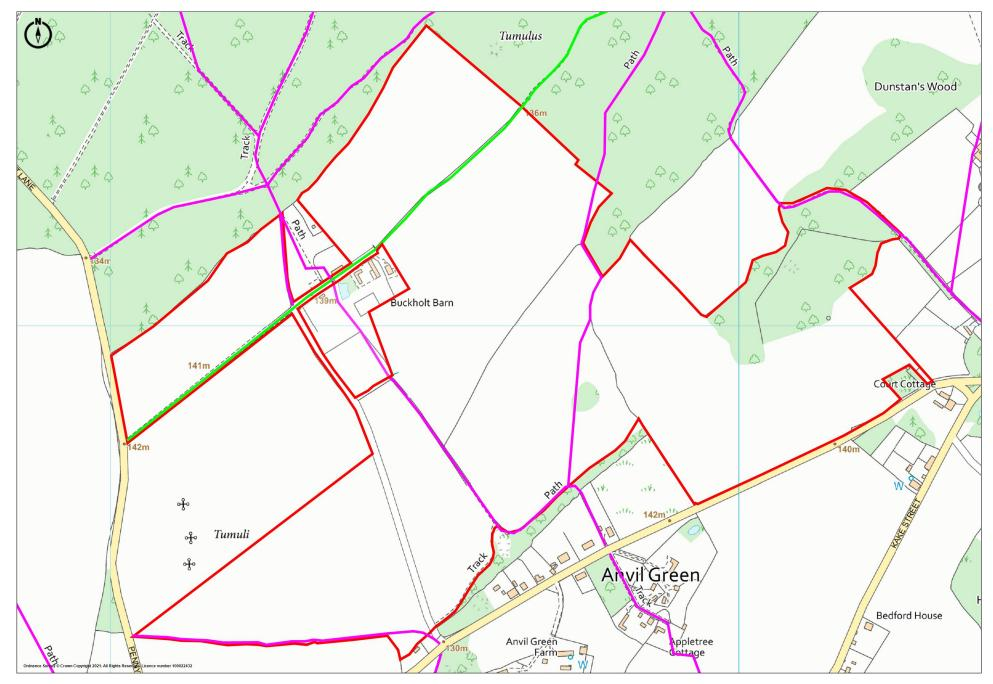
confidentiality nor will they act in contravention of their obligations under the Data Protection Act 1998.





Ordnance Survey © Crown Copyright 2022. All Rights Reserved. Licence number 100022432 Plotted Scale - 1:8500. Paper Size - A4

Land at Buckholt Farm





Ordnance Survey © Crown Copyright 2021. All Rights Reserved. Licence number 100022432 Plotted Scale - 1:6000. Paper Size - A4

SCHEDULE 1 Regulation 2(2)(a)

Application Form

Form CA16

Application Form for deposits under section 31(6) of the Highways Act 1980 and section15A(1) of the Commons Act 2006

Please read the following guidance carefully before completing this form

I. Guidance relating to completion of this form is available from <u>https://www.gov.uk/town-and-</u><u>village-greens-how-to-register</u>. Please refer to these separate notes when completing this form.

2. Parts A and F must be completed in all cases.

3. The form must be signed and dated by, or by a duly authorised representative of, every owner of land towhich the application relates who is an individual, and by the secretary or some other duly authorised officer of every owner of land to which the application relates which is a body corporate or an unincorporated association.

4. In the case of land in joint ownership all the joint owners must complete paragraphs 2 and 3 of Part Aand complete and sign the application in Part F, unless a duly authorised representative completes and signs the form on behalf of all of the owners of the land. Paragraph 3 should be completed in full to clearly explain the capacity of each applicant e.g. trustee, landowner's managing agent, executor.

5. 'Owner' is defined in section 61(3) of the Commons Act 2006 and section 31(7) of the Highways Act1980 and means, broadly, a legal owner of the freehold interest in the land.

6. Where the application relates to more than one parcel of land, a description of each parcel should beincluded in Paragraph 4 of Part A and the remainder of the form should be completed to clearly identifywhich statement and/or declaration relates to which parcel of land. This may require the insertion of additional wording. See separate notes for further guidance. Multiple parcels of land should be clearly identified by coloured edging on any accompanying map.

7. Where a statement or declaration requires reference to colouring shown on an accompanying map or previously lodged map, the colouring must be clearly specified and must match that shown on the relevantmap. For example, if a footpath is specified in a Part C declaration as shown coloured brown, the accompanying map or previously deposited map referred to must reflect that colouring.

8. An application must be accompanied by an ordnance map, or (in respect of declarations under Part C or statements under Part D of this form) refer to a map previously deposited in accordance with the Commons (Registration of Town or Village Greens) and Dedicated Highways (Landowner Statements andDeclaration) (England) Regulations 2013 or (if deposited before 1st October 2013) in accordance with section 31(6) of the Highways Act 1980. Any accompanying map must be an ordnance map at a scale of not less than 1:10,560 showing the boundary of the land to which the application relates in coloured edging.

9. An application must be accompanied by the requisite fee – please ask the appropriate authority fordetails.

10. 'Appropriate authority' means (a) in relation to a map or statement deposited or declaration lodgedunder section 31(6) of that Act, an appropriate council (as defined in section 31(7) of the Highways Act1980); and (b) in relation to a statement and map deposited under section 15A(1) of the 2006 Act, a commons registration authority (defined in section 4 of the Commons Act 2006 and section 2 of the Commons Registration Act 1965). In practice, the appropriate council and commons registration authority will usually be the same body.

PART A: Information relating to the applicant and land to which the application relates <i>(all applicants must complete this Part)</i>	
1. Name of appropriate authority to which the application is addressed:	
Kent County Council	
2. Name and full address (including postcode) of applicant:	
Esther Goodhew of Lambert and Foster, 77 Commercial Road, Paddock Wood, TN12 6DS	
3. Status of applicant (tick relevant box or boxes):	
I am (a) the owner of the land(s) described in paragraph 4. (b) X making this application and the statements (dealerstions it contains on behalf of	
(b) X making this application and the statements/declarations it contains on behalf of Robert Maylam who is the owner of the lands described in paragraph 4 and in my capacity as Agent	
4. Insert description of the land(s) to which the application relates (including full address and postcode):	
 Land at Sole Street Farm and Buckholt Farm comprising the following parcels: Part of Sole Street Farm, Sole Street, Crundale, Canterbury, Kent CT4 7ET Land lying to the south of Sole Street Farm, Sole Street, Crundale, Canterbury, Kent CT4 7ET Land on the west side of Richdove Road and land on the east and west sides of Penny Pot Lane, Crundale CT4 7EU Land at Buckholt Farm, Anvil Green, Canterbury Kent CT4 7EU 	
5. Ordnance Survey six-figure grid reference(s) of a point within the area of land(s) to which theapplication relates (if known):	
• TR100488	
 TR100494 TR101494 TR101494 	
• TR109498	
6. This deposit comprises the following statement(s) and/or declarations:	
Parts A, C, E and F	

PART C: Declaration under section 31(6) of the Highways Act 1980

1. Robert Maylam is the owner of the land described in paragraph 4 of Part A of this form and shown edged red on the map accompanying this declaration and that lodged with Kent County Council on 6th October 2023

2. On the 6th October 2023, I, Esther Goodhew, on behalf of the owner, Robert Maylam, deposited with Kent County Council, being the appropriate council, a statement accompanied by a map showing Robert Maylam's property edged red which stated that:

the ways shown coloured purple on that map and on the map accompanying this declaration had been dedicated as public footpaths

the ways shown coloured green on that map and on the map accompanying this declaration had been dedicated as public bridleways

no other ways had been dedicated as highways over Robert Maylam's property.

4. No additional ways have been dedicated over the land edged red on the map accompanying this declaration and that referenced in paragraph 1 above since the statement dated 6th October 2023 referred to in paragraph 2 above and at the present time Robert Maylam has no intention of dedicating any more public rights of way over the property.

PART E: Additional information relevant to the application

The relation to the Land at Buckholt Farm, Anvil Green, Canterbury Kent CT4 7EU, the land edged red within the wider red outline is **not** included in the application.

PART F: Statement of Truth (all applicants must complete this Part)

WARNING: If you dishonestly enter information or make a statement that you know is, or might be,untrue or misleading, and intend by doing so to make a gain for yourself or another person, or to cause loss or the risk of loss to another person, you may commit the offence of fraud under section 1 of the Fraud Act 2006, the maximum penalty for which is 10 years' imprisonment or an unlimited fine, or both.

I BELIEVE THAT THE FACTS AND MATTERS CONTAINED IN THIS FORM ARE TRUE

Signature (of the person making the statement of truth):

Print full name: ESTHER GOODHEW

Date: 3/10/2023

You should keep a copy of the completed form

Data Protection Act 1998 - Fair Processing Notice

The purpose of this Fair Processing Notice is to inform you of the use that will be made of your personaldata, as required by the Data Protection Act 1998.

The appropriate authority (see explanation of definition in above guidance notes) in England is the datacontroller in respect of any personal data that you provide when you complete this form.

The information that you provide will be used by the appropriate authority in its duties to process applications to deposit statements, maps and declarations under section 31(6) the Highways Act 1980 and statements under section 15A(1) of the Commons Act 2006. The information you provide will also be usedby the appropriate authority in its duty to update the registers in which details of such deposits are recordedunder the Dedicated Highways (Registers under Section 31A of the Highways Act 1980) (England) Regulations 2007 and the Commons (Registration of Town or Village Greens) and Dedicated Highways (Landowner Statements and Declarations) (England) Regulations 2013.

The appropriate authority is required by the legislation above to maintain a register which holds information provided in this form, which can be inspected online or in person by members of the public onrequest. It may also be required to release information, including personal data and commercial information, on request under the Environmental Information Regulations 2004 or the Freedom of Information Act 2000. However, the appropriate authority will not permit any unwarranted breach of

confidentiality nor will they act in contravention of their obligations under the Data Protection Act 1998.