## **Application Form**

## Form CA16

# Application Form for deposits under section 31(6) of the Highways Act 1980 and section 15A(1) of the Commons Act 2006

#### Please read the following guidance carefully before completing this form

1. Guidance relating to completion of this form is available from <u>https://www.gov.uk/town-and-village-greens-how-to-register</u>. Please refer to these separate notes when completing this form.

2. Parts A and F must be completed in all cases.

3. The form must be signed and dated by, or by a duly authorised representative of, every owner of land to which the application relates who is an individual, and by the secretary or some other duly authorised officer of every owner of land to which the application relates which is a body corporate or an unincorporated association.

4. In the case of land in joint ownership all the joint owners must complete paragraphs 2 and 3 of Part A and complete and sign the application in Part F, unless a duly authorised representative completes and signs the form on behalf of all of the owners of the land. Paragraph 3 should be completed in full to clearly explain the capacity of each applicant e.g. trustee, landowner's managing agent, executor.

5. 'Owner' is defined in section 61(3) of the Commons Act 2006 and section 31(7) of the Highways Act 1980 and means, broadly, a legal owner of the freehold interest in the land.

6. Where the application relates to more than one parcel of land, a description of each parcel should be included in Paragraph 4 of Part A and the remainder of the form should be completed to clearly identify which statement and/or declaration relates to which parcel of land. This may require the insertion of additional wording. See separate notes for further guidance. Multiple parcels of land should be clearly identified by coloured edging on any accompanying map.

7. Where a statement or declaration requires reference to colouring shown on an accompanying map or previously lodged map, the colouring must be clearly specified and must match that shown on the relevant map. For example, if a footpath is specified in a Part C declaration as shown coloured brown, the accompanying map or previously deposited map referred to must reflect that colouring.

8. An application must be accompanied by an ordnance map, or (in respect of declarations under Part C or statements under Part D of this form) refer to a map previously deposited in accordance with the Commons (Registration of Town or Village Greens) and Dedicated Highways (Landowner Statements and Declaration) (England) Regulations 2013 or (if deposited before 1st October 2013) in accordance with section 31(6) of the Highways Act 1980. Any accompanying map must be an ordnance map at a scale of not less than 1:10,560 showing the boundary of the land to which the application relates in coloured edging.

9. An application must be accompanied by the requisite fee – please ask the appropriate authority for details.

10. 'Appropriate authority' means (a) in relation to a map or statement deposited or declaration lodged under section 31(6) of that Act, an appropriate council (as defined in section 31(7) of the Highways Act 1980); and (b) in relation to a statement and map deposited under section 15A(1) of the 2006 Act, a commons registration authority (defined in section 4 of the Commons Act 2006 and section 2 of the Commons Registration Act 1965). In practice, the appropriate council and commons registration authority will usually be the same body.

PART A: Information relating to the applicant and land to which the application			
relates (all applicants must complete this Part)			
1. Name of appropriate authority to which the application is addressed:			
Kent County Council			
2. Name and full address (including postcode) of applicant:			
Matthew Sawdon, Hobbs Parker Property Consultants LLP, Romney House, Monument Way, Orbital Park, Ashford, Kent, TN24 0HB.			
3. Status of applicant (tick relevant box or boxes):			
I am (a) the owner of the land(s) described in paragraph 4.			
(b) $X$ making this application and the statements/declarations it contains on behalf of <b>Amanda Fehr-Goodman</b> who is the owner of the lands described in paragraph 4 and in my capacity as <b>agent</b> .			
4. Insert description of the land(s) to which the application relates (including full address and postcode):			
<ul> <li>a) Land to the North of Burmarsh Road, West Hythe, Hythe, Kent, CT21 4NJ</li> <li>b) Land to the South of West Hythe Road, West Hythe, Hythe, Kent, CT21 4NS</li> <li>c) Land to the South of Lower Wall Road, West Hythe, Hythe, Kent, CT21 4NW</li> <li>d) Land to North of Royal Military Canal, West Hythe, Hythe, Kent, CT21 4NU</li> <li>e) Land to the East of Burmarsh Road, Burmarsh, Romney Marsh, Kent, TN29 0JR</li> <li>f) Land to the East of Burmarsh Road, Burmarsh, Romney Marsh, Kent, TN29 0JR</li> <li>g) Land to the West of Burmarsh Road, Burmarsh, Romney Marsh, Kent, TN29 0JR</li> <li>g) Land to the West of Burmarsh Road, Burmarsh, Romney Marsh, Kent, TN29 0JR</li> <li>h) Land to the South of Church Road, Burmarsh, Romney Marsh, Kent, TN29 0JG</li> <li>i) Land to the South of Hythe Road, Dymchurch, Romney Marsh, Kent, TN29 0JJ</li> <li>j) Land to the North of Hythe Road, Dymchurch, Romney Marsh, Kent, TN29 0LN</li> <li>k) Land to the South of St Marys Road, Dymchurch, Romney Marsh, Kent, TN29 0PW</li> <li>l) Land to the North of St Marys Road, Dymchurch, Romney Marsh, Kent, TN29 0PW</li> <li>m) Land to the East of Nesbit Road, St Marys Bay, Romney Marsh, Kent, TN29 0SF</li> </ul>			
5. Ordnance Survey six-figure grid reference(s) of a point within the area of land(s) to which the application relates (if known):			
a) TR122335 b) TR121337 c) TR118332 d) TR133261 e) TR105317 f) TR106315 g) TR098314 h) TR099318 i) TR109302 j) TR104301 k) TR090289 l) TR089293 m) TR089279			

6. This deposit comprises the following statement(s) and/or declarations (delete Parts B, C, or D where not applicable):

X Part B (Highways Statement)

-Part C (Highways Declaration)

X Part D (Landowners Statement)

### PART B: Statement under section 31(6) of the Highways Act 1980

Amanda Fehr-Goodman is the owner of the land described in paragraph 4 of Part A of this form and shown edged in red on the map accompanying this statement.

Ways shown blue on the accompanying maps are public footpaths

No other ways over the land shown edged in red on the accompanying map have been dedicated as highways.

#### PART C: Declaration under section 31(6) of the Highways Act 1980

Not included

## PART D: Statement under section 15A(1) of the Commons Act 2006

Amanda Fehr-Goodman is the owner of the land described in paragraph 4 of Part A of this form and shown edged red on the maps accompanying this statement.

Amanda Fehr-Goodman wishes to bring to an end any period during which persons may have indulged as of right in lawful sports and pastimes on the whole or any part of the land shown edged red on the accompanying maps.

PART E: Additional information relevant to the application (insert any additional information relevant to the application) None

#### PART F: Statement of Truth (all applicants must complete this Part)

WARNING: If you dishonestly enter information or make a statement that you know is, or might be, untrue or misleading, and intend by doing so to make a gain for yourself or another person, or to cause loss or the risk of loss to another person, you may commit the offence of fraud under section 1 of the Fraud Act 2006, the maximum penalty for which is 10 years' imprisonment or an unlimited fine, or both.

#### I BELIEVE THAT THE FACTS AND MATTERS CONTAINED IN THIS FORM ARE TRUE

Signature (of the person making the statement of truth)

Print full name: Matthew John Sawdon

Date: 23 May 2024

You should keep a copy of the completed form

#### Data Protection Act 1998 - Fair Processing Notice

The purpose of this Fair Processing Notice is to inform you of the use that will be made of your personal data, as required by the Data Protection Act 1998.

The appropriate authority (see explanation of definition in above guidance notes) in England is the data controller in respect of any personal data that you provide when you complete this form.

The information that you provide will be used by the appropriate authority in its duties to process applications to deposit statements, maps and declarations under section 31(6) the Highways Act 1980 and statements under section 15A(1) of the Commons Act 2006. The information you provide will also be used by the appropriate authority in its duty to update the registers in which details of such deposits are recorded under the Dedicated Highways (Registers under Section 31A of the Highways Act 1980) (England) Regulations 2007 and the Commons (Registration of Town or Village Greens) and Dedicated Highways (Landowner Statements and Declarations) (England) Regulations 2013.

The appropriate authority is required by the legislation above to maintain a register which holds information provided in this form, which can be inspected online or in person by members of the public on request. It may also be required to release information, including personal data and commercial information, on request under the Environmental Information Regulations 2004 or the Freedom of Information Act 2000. However, the appropriate authority will not permit any unwarranted breach of confidentiality nor will they act in contravention of their obligations under the Data Protection Act 1998.

## **Application Form**

## Form CA16

# Application Form for deposits under section 31(6) of the Highways Act 1980 and section 15A(1) of the Commons Act 2006

#### Please read the following guidance carefully before completing this form

1. Guidance relating to completion of this form is available from <u>https://www.gov.uk/town-and-village-greens-how-to-register</u>. Please refer to these separate notes when completing this form.

2. Parts A and F must be completed in all cases.

3. The form must be signed and dated by, or by a duly authorised representative of, every owner of land to which the application relates who is an individual, and by the secretary or some other duly authorised officer of every owner of land to which the application relates which is a body corporate or an unincorporated association.

4. In the case of land in joint ownership all the joint owners must complete paragraphs 2 and 3 of Part A and complete and sign the application in Part F, unless a duly authorised representative completes and signs the form on behalf of all of the owners of the land. Paragraph 3 should be completed in full to clearly explain the capacity of each applicant e.g. trustee, landowner's managing agent, executor.

5. 'Owner' is defined in section 61(3) of the Commons Act 2006 and section 31(7) of the Highways Act 1980 and means, broadly, a legal owner of the freehold interest in the land.

6. Where the application relates to more than one parcel of land, a description of each parcel should be included in Paragraph 4 of Part A and the remainder of the form should be completed to clearly identify which statement and/or declaration relates to which parcel of land. This may require the insertion of additional wording. See separate notes for further guidance. Multiple parcels of land should be clearly identified by coloured edging on any accompanying map.

7. Where a statement or declaration requires reference to colouring shown on an accompanying map or previously lodged map, the colouring must be clearly specified and must match that shown on the relevant map. For example, if a footpath is specified in a Part C declaration as shown coloured brown, the accompanying map or previously deposited map referred to must reflect that colouring.

8. An application must be accompanied by an ordnance map, or (in respect of declarations under Part C or statements under Part D of this form) refer to a map previously deposited in accordance with the Commons (Registration of Town or Village Greens) and Dedicated Highways (Landowner Statements and Declaration) (England) Regulations 2013 or (if deposited before 1st October 2013) in accordance with section 31(6) of the Highways Act 1980. Any accompanying map must be an ordnance map at a scale of not less than 1:10,560 showing the boundary of the land to which the application relates in coloured edging.

9. An application must be accompanied by the requisite fee – please ask the appropriate authority for details.

10. 'Appropriate authority' means (a) in relation to a map or statement deposited or declaration lodged under section 31(6) of that Act, an appropriate council (as defined in section 31(7) of the Highways Act 1980); and (b) in relation to a statement and map deposited under section 15A(1) of the 2006 Act, a commons registration authority (defined in section 4 of the Commons Act 2006 and section 2 of the Commons Registration Act 1965). In practice, the appropriate council and commons registration authority will usually be the same body.

PART A: Information relating to the applicant and land to which the application			
relates (all applicants must complete this Part)			
1. Name of appropriate authority to which the application is addressed:			
Kent County Council			
2. Name and full address (including postcode) of applicant:			
Matthew Sawdon, Hobbs Parker Property Consultants LLP, Romney House, Monument Way, Orbital Park, Ashford, Kent, TN24 0HB.			
3. Status of applicant (tick relevant box or boxes):			
<ul> <li>I am</li> <li>(a) the owner of the land(s) described in paragraph 4.</li> <li>(b) X making this application and the statements/declarations it contains on behalf of Amanda Fehr-Goodman who is the owner of the lands described in paragraph 4 and in my capacity as agent.</li> </ul>			
<ul> <li>4. Insert description of the land(s) to which the application relates (including full address and postcode): <ul> <li>a) Land to the North of Burmarsh Road, West Hythe, Hythe, Kent, CT21 4NJ</li> <li>b) Land to the South of Vest Hythe Road, West Hythe, Hythe, Kent, CT21 4NS</li> <li>c) Land to the South of Lower Wall Road, West Hythe, Hythe, Kent, CT21 4NW</li> <li>d) Land to North of Royal Military Canal, West Hythe, Hythe, Kent, CT21 4NU</li> <li>e) Land to the East of Burmarsh Road, Burmarsh, Romney Marsh, Kent, TN29 0JR</li> <li>f) Land to the East of Burmarsh Road, Burmarsh, Romney Marsh, Kent, TN29 0JR</li> <li>g) Land to the West of Burmarsh Road, Burmarsh, Romney Marsh, Kent, TN29 0JR</li> <li>h) Land to the South of Church Road, Burmarsh, Romney Marsh, Kent, TN29 0JR</li> <li>h) Land to the South of Church Road, Dymchurch, Romney Marsh, Kent, TN29 0JG</li> <li>i) Land to the South of Hythe Road, Dymchurch, Romney Marsh, Kent, TN29 0JJ</li> <li>j) Land to the South of St Marys Road, Dymchurch, Romney Marsh, Kent, TN29 0LN</li> <li>k) Land to the North of St Marys Road, Dymchurch, Romney Marsh, Kent, TN29 0PW</li> <li>l) Land to the South of St Marys Road, Dymchurch, Romney Marsh, Kent, TN29 0PW</li> <li>l) Land to the East of Nesbit Road, St Marys Bay, Romney Marsh, Kent, TN29 0SF</li> </ul> </li> <li>5. Ordnance Survey six-figure grid reference(s) of a point within the area of land(s) to which the application relates (if known): <ul> <li>a) TR122335</li> <li>b) TR121337</li> <li>c) TR118332</li> <li>d) TR13261</li> <li>e) TR105317</li> <li>f) TR106315</li> <li>g) TR09318</li> <li>i) TR104301</li> <li>k) TR090289</li> <li>i) TR08233</li> </ul> </li> </ul>			

6. This deposit comprises the following statement(s) and/or declarations (delete Parts B, C, or D where not applicable):

X Part B (Highways Statement)

X Part C (Highways Declaration)

X Part D (Landowners Statement)

#### PART B: Statement under section 31(6) of the Highways Act 1980

Amanda Fehr Goodman is the owner of the land described in paragraph 4 of Part A of this form and shown edged in **red** on the map accompanying this statement.

Ways shown blue on the accompanying maps are public footpaths

No other ways over the land shown edged in red on the accompanying map have been dedicated as highways.

#### PART C: Declaration under section 31(6) of the Highways Act 1980

- Amanda Fehr-Goodman is the owner of lands described in paragraph 4 of Part A of this form and shown edged in red on the maps accompanying this Declaration/lodged with Kent County Council on the 23<sup>rd</sup> May 2024.
- On the 23<sup>rd</sup> May 2024, Amanda Fehr-Goodman deposited with Kent County Council, being the appropriate council, a statement accompanied by a map showing Amanda Fehr-Goodman's property edged in red which stated that:

The ways shown **blue** on that map (and the map accompanying this declaration) had been dedicated as public footpaths

No other ways had been dedicated as highways over Amanda Fehr-Goodman's property.

 No additional ways have been dedicated over the land edged red on the maps accompanying this declaration since the statement deposited on 23<sup>rd</sup> May 2024 referred to in paragraph 2 above and at the present time Amanda Fehr-Goodman has no intention of dedicating any more public rights of way over the property.

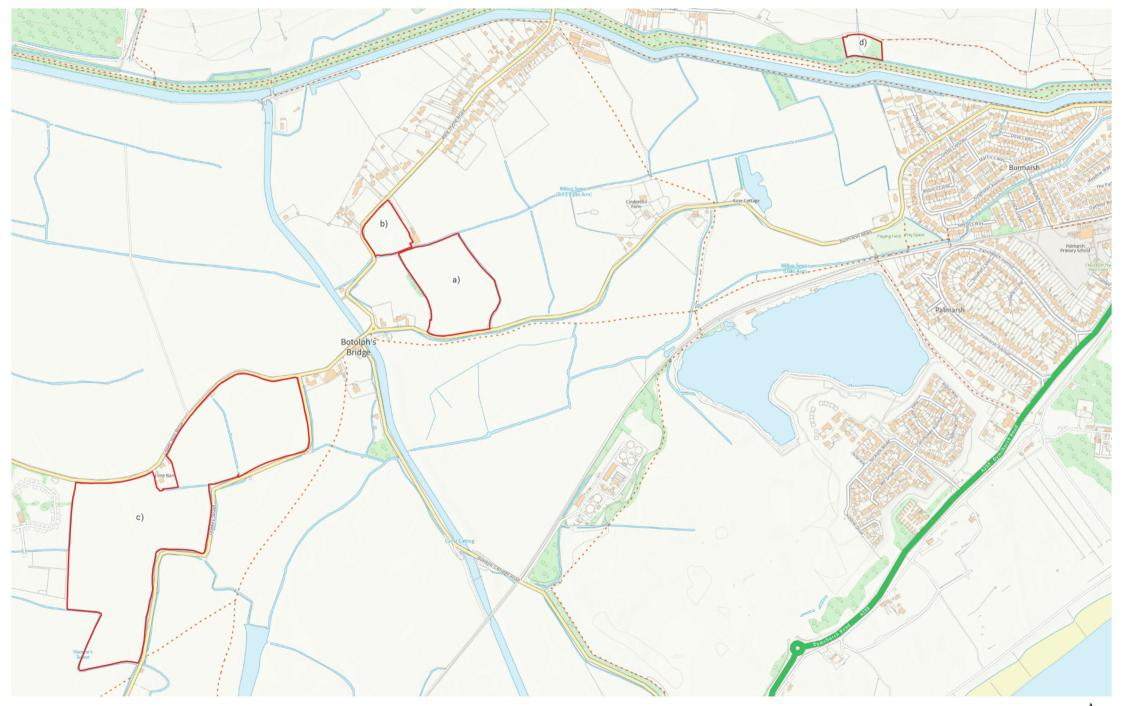
#### PART D: Statement under section 15A(1) of the Commons Act 2006

Amanda Fehr Goodman is the owner of the land described in paragraph 4 of Part A of this form and shown edged red on the map accompanying this statement.

Amanda Fehr Goodman wishes to bring to an end any period during which persons may have indulged as of right in lawful sports and pastimes on the whole or any part of the land shown edged red on the accompanying map.

PART E: Additional information relevant to the application		
(insert any additional information relevant to the application)		
None		
PART F: Statement of Truth		
(all applicants must complete this Part)		
WARNING: If you dishonestly enter information or make a statement that you know is, or might be, untrue or misleading, and intend by doing so to make a gain for yourself or another person, or to cause loss or the risk of loss to another person, you may commit the offence of fraud under section 1 of the Fraud Act 2006, the maximum penalty for which is 10 years' imprisonment or an unlimited fine, or both.		
I BELIEVE THAT THE FACTS AND MATTERS CONTAINED IN THIS FORM ARE TRUE		
Signature (of the person making the statement of truth)		
Print full name: Matthew John Sawdon		
Date: 27 June 2024		
You should keep a copy of the completed form		
Data Protection Act 1998 - Fair Processing Notice		
The purpose of this Fair Processing Notice is to inform you of the use that will be made of your personal data, as required by the Data Protection Act 1998.		
The appropriate authority (see explanation of definition in above guidance notes) in England is the data controller in respect of any personal data that you provide when you complete this form.		
The information that you provide will be used by the appropriate authority in its duties to process applications to deposit statements, maps and declarations under section 31(6) the Highways Act 1980 and statements under section 15A(1) of the Commons Act 2006. The information you provide will also be used by the appropriate authority in its duty to update the registers in which details of such deposits are recorded under the Dedicated Highways (Registers under Section 31A of the Highways Act 1980) (England) Regulations 2007 and the Commons (Registration of Town or Village Greens) and Dedicated Highways (Landowner Statements and Declarations) (England) Regulations 2013.		
The appropriate authority is required by the legislation above to maintain a register which holds information provided in this form, which can be inspected online or in person by members of the public on request. It may also be required to release information, including personal data and commercial information, on request under the Environmental Information Regulations 2004 or the Freedom of Information Act 2000. However, the appropriate authority will not permit any unwarranted breach of confidentiality nor will they act in contravention of their obligations under the Data Protection Act 1998.		

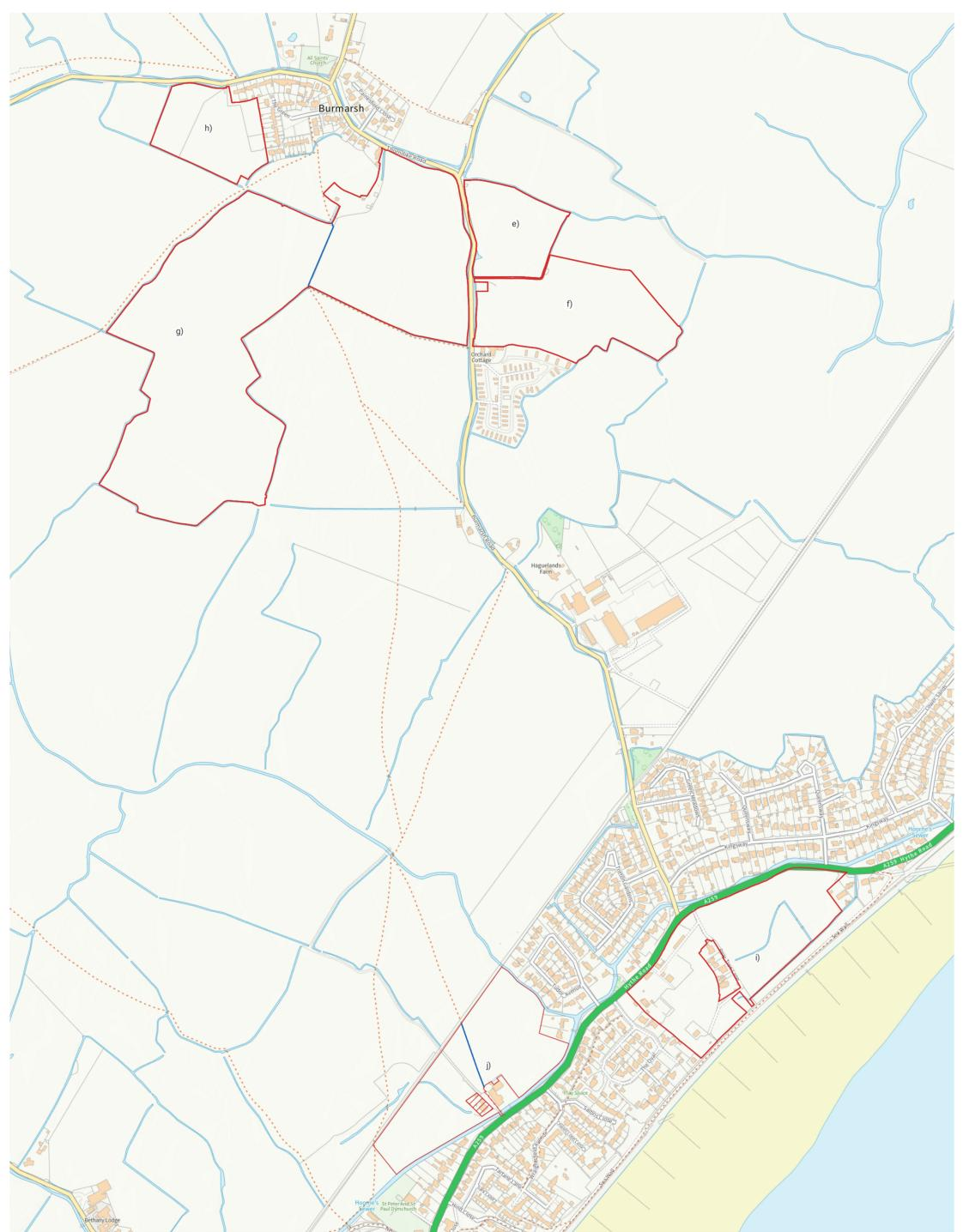




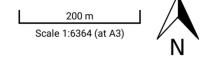


N

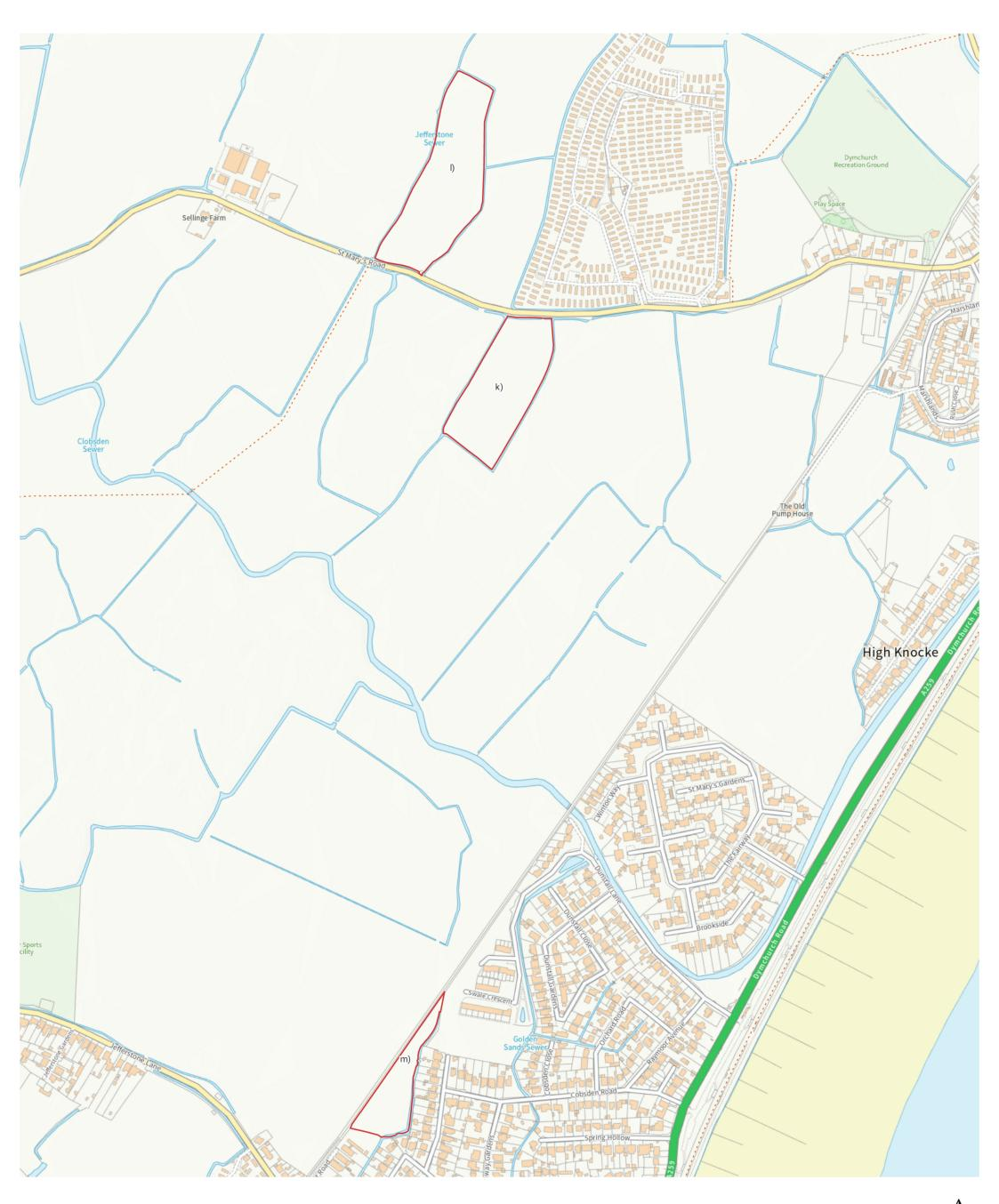




Produced on May 23, 2024. © Crown copyright and database right 2024 (licence number 100059532)

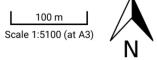






Produced on May 23, 2024.

 $\ensuremath{\textcircled{\sc c}}$  Crown copyright and database right 2024 (licence number 100059532)



## Form CA17

## Notice of landowner deposit statement under section 31(6) of the Highways Act 1980 and/or section 15A(1) of the Commons Act 2006

## The Kent County Council

An application to deposit a map and statement and subsequently lodge a declaration under section 31(6) of the Highways Act 1980 and deposit a statement under section 15A(1) of the Commons Act 2006] has been made in relation to the land described below and shown edged red on the accompanying map, reference **11/24**. Deposit applications enable a landowner to protect their land against the establishment of any/further public rights of way and/or registration of the land as a village green.

## PLEASE NOTE:

This deposit does not affect existing recorded public rights of way but may affect any unrecorded rights over the land described below. Deposits made under section 31(6) of the Highways Act 1980 may prevent deemed dedication of public rights of way over such land under section 31(1) of that Act. Deposits made under section 15A(1) of the Commons Act 2006 may affect the ability to register such land as a town or village green under section 15 of that Act. Please see guidance at:

http://www.defra.gov.uk/rural/protected/greens/ for further information.

There is no means of objection to this statement.

## Description of the land:

Parcel A) Land to the north of Burmarsh Road, West Hythe, Kent, CT21 4NJ;

Parcel B) Land to the south of West Hythe Road, West Hythe, Kent, CT21 4NS;

Parcel C) land to the south of Lower Wall Road, West Hythe, Kent, CT21 4NW;

Parcel D) land to the north of Royal Military Canal, West Hythe, Kent, CT21 4NU

Name of the Parish, Ward or District in which the land is situated:

Folkestone and Hythe

The deposit was submitted by Mr Matthew Sawdon (Hobbs Parker Property Consultants) for Amanda Fehr-Goodman and was received by this authority on 23/05/2024.

The authority maintains a register of maps, statements and declarations deposited under section 31(6) of the Highways Act 1980 and section 15B of the Commons Act 2006.

This register can be accessed online at: http://www.kent.gov.uk/environment-waste-andplanning/public-rights-of-way/managing-public-rights-of-way/landowner-protection or can be inspected free of charge at the address below at the times indicated below:

PROW & Access Service, Invicta House - County Hall, Maidstone, Kent, ME14 1XX Monday-Friday between the hours of 10.00am-4.00pm. For further information on this subject or to make an appointment to view the register in the office, please contact Emma Peters on 03000 41 61 22.

Signed on behalf of The Kent County Council: Graham He . Name and Position of Signatory: Graham Rusling, **PROW & Access Service Manager** Date: 23 August 2024



This notice may be removed after 23 October 2024

## Form CA17

### Notice of landowner deposit statement under section 31(6) of the Highways Act 1980 and/or section 15A(1) of the Commons Act 2006

## The Kent County Council

An application to deposit a map and statement and subsequently lodge a declaration under section 31(6) of the Highways Act 1980 and deposit a statement under section 15A(1) of the Commons Act 2006] has been made in relation to the land described below and shown edged red on the accompanying map, reference **11/24**. Deposit applications enable a landowner to protect their land against the establishment of any/further public rights of way and/or registration of the land as a village green.

## PLEASE NOTE:

This deposit does not affect existing recorded public rights of way but may affect any unrecorded rights over the land described below. Deposits made under section 31(6) of the Highways Act 1980 may prevent deemed dedication of public rights of way over such land under section 31(1) of that Act. Deposits made under section 15A(1) of the Commons Act 2006 may affect the ability to register such land as a town or village green under section 15 of that Act. Please see guidance at:

http://www.defra.gov.uk/rural/protected/greens/ for further information.

There is no means of objection to this statement.

## Description of the land:

Parcel E) land to the east of Burmarsh Road, Burmarsh, Romney Marsh, Kent, TN29 0JR; Parcel F) land to the east of Burmarsh Road, Burmarsh, Romney Marsh, Kent, TN29 0JR; Parcel G) land to the west of Burmarsh Road, Burmarsh, Romney Marsh, Kent, TN29 0JR; Parcel H) land to the south of Church Road, Burmarsh, Romney Marsh, Kent, TN29 0JG; Parcel I) land to the south of Hythe Road, Dymchurch, Romney Marsh, Kent, TN29 0TJ; Parcel J) land to the north of Hythe Road, Dymchurch Romney Marsh, Kent, TN29 0LN;

Name of the Parish, Ward or District in which the land is situated:

Folkestone and Hythe

The deposit was submitted by Mr Matthew Sawdon (Hobbs Parker Property Consultants) for Amanda Fehr-Goodman and was received by this authority on 23/05/2024.

The authority maintains a register of maps, statements and declarations deposited under section 31(6) of the Highways Act 1980 and section 15B of the Commons Act 2006.

This register can be accessed online at: <u>http://www.kent.gov.uk/environment-waste-and-planning/public-rights-of-way/managing-public-rights-of-way/landowner-protection</u> or can be inspected free of charge at the address below at the times indicated below:

PROW & Access Service, Invicta House – County Hall, Maidstone, Kent, ME14 1XX Monday-Friday between the hours of 10.00am-4.00pm. For further information on this subject or to make an appointment to view the register in the office, please contact **Emma Peters on 03000 41 61 22**.

Signed on behalf of **The Kent County Council**: *Name and Position of Signatory*: Graham Rusling, PROW & Access Service Manager Date: 23 August 2024

Graham Alto .



This notice may be removed after 23 October 2024

## Form CA17

## Notice of landowner deposit statement under section 31(6) of the Highways Act 1980 and/or section 15A(1) of the Commons Act 2006

## The Kent County Council

An application to deposit a map and statement and subsequently lodge a declaration under section 31(6) of the Highways Act 1980 and deposit a statement under section 15A(1) of the Commons Act 2006] has been made in relation to the land described below and shown edged red on the accompanying map, reference 11/24. Deposit applications enable a landowner to protect their land against the establishment of any/further public rights of way and/or registration of the land as a village green.

## PLEASE NOTE:

This deposit does not affect existing recorded public rights of way but may affect any unrecorded rights over the land described below. Deposits made under section 31(6) of the Highways Act 1980 may prevent deemed dedication of public rights of way over such land under section 31(1) of that Act. Deposits made under section 15A(1) of the Commons Act 2006 may affect the ability to register such land as a town or village green under section 15 of that Act. Please see guidance at:

http://www.defra.gov.uk/rural/protected/greens/ for further information.

There is no means of objection to this statement.

## Description of the land:

Parcel K) land to the south of St Mary's Road, Dymchurch, Romney Marsh, Kent, TN29 0PW;

Parcel L) land to the north of St Marvs Road. Dymchurch. Romney Marsh. Kent, TN29 0PW: Parcel M) land to the East of Nesbit Road, St Marys Bay, Romney Marsh, Kent, TN29 0SF

Name of the Parish. Ward or District in which the land is situated:

Folkestone and Hythe

The deposit was submitted by Mr Matthew Sawdon (Hobbs Parker Property Consultants) for Amanda Fehr-Goodman and was received by this authority on 23/05/2024.

The authority maintains a register of maps, statements and declarations deposited under section 31(6) of the Highways Act 1980 and section 15B of the Commons Act 2006.

This register can be accessed online at: http://www.kent.gov.uk/environment-waste-andplanning/public-rights-of-way/managing-public-rights-of-way/landowner-protection or can be inspected free of charge at the address below at the times indicated below:

PROW & Access Service, Invicta House - County Hall, Maidstone, Kent, ME14 1XX Monday-Friday between the hours of 10.00am-4.00pm. For further information on this subject or to make an appointment to view the register in the office, please contact Emma Peters on 03000 41 61 22.

Signed on behalf of The Kent County Council: Graham Ho

Name and Position of Signatory: Graham Rusling, **PROW & Access Service Manager** 



Date: 23 August 2024

## This notice may be removed after 23 October 2024

# KENT COUNTY COUNCIL REGISTER OF DEPOSITS



KCC Reference number: 11/24

- ✓ Highways Statement
  - Landowner Statement
  - Highways Declaration

Date Deposit application received: 23/05/2024

Date on which any Highways Declaration expires: 28/06/2044

.....

Details of the land:

Districts	Folkestone and Hythe
Parishes	Burmarsh, Dymchurch, Hythe, St Mary in the Marsh
Address & postcode of buildings on land parcels	a) Land to the north of Burmarsh Road, West Hythe, Kent, CT21 4NJ; b) Land to the south of West Hythe Road, West Hythe, Kent, CT21 4NS; c) land to the south of Lower Wall Road, West Hythe, Kent, CT21 4NW; d) land to the north of Royal Military Canal, West Hythe, Kent, CT21 4NU; e) land to the east of Burmarsh Road, Burmarsh, Romney Marsh, Kent, TN29 0JR; f) land to the east of Burmarsh Road, Burmarsh, Romney Marsh, Kent, TN29 0JR; g) land to the west of Burmarsh Road, Burmarsh, Romney Marsh, Kent, TN29 0JR; h) land to the south of Church Road, Burmarsh, Romney

	Marsh, Kent, TN29 0JG; i) land to the south of Hythe Road, Dymchurch, Romney Marsh, Kent, TN29 0TJ; j) land to the north of Hythe Road, Dymchurch Romney Marsh, Kent, TN29 0LN; k) land to the south of St Mary's Road, Dymchurch, Romney Marsh, Kent, TN29 0PW; l) land to the north of St Marys Road, Dymchurch, Romney Marsh, Kent, TN29 0PW; m) land to the East of Nesbit Road, St Marys Bay, Romney Marsh, Kent, TN29 0SF
Nearest town/city	Dymchurch
OS 6-figure grid reference	TR 096 293

KCC Contact: Definitive Map Officer

Tel: 03000 41 71 71

Email: prow@kent.gov.uk