# KENT COUNTY COUNCIL REGISTER OF DEPOSITS



# KCC Reference number: TH/ROW4/HQ/449



**Highways Statement** 

Landowner Statement

Date Deposit application received: 12/10/2017

Date on which any Highways Declaration expires: 12/10/2037

.....

Details of the land:

Districts	Canterbury
Parishes	Stelling Minnis, Upper Hardres, Waltham
Address & postcode of buildings on land parcels	Land at High Chimneys Farm, Split Lane, Stelling Minnis, Canterbury, Kent, CT4 6BA including land at Scarps Farm, Gaylees Farm and Waddenhall Farm
Nearest town/city	Stelling Minnis
OS 6-figure grid reference	TR 144 473

KCC Contact: Definitive Map Officer

Tel: 03000 41 71 71

Email: prow@kent.gov.uk

PART A: Information relating to the applicant and land to which the application relates (all applicants must complete this Part) 1. Name of appropriate authority to which the application is addressed: KENT COUNTY COUNCIL Name and full address (including postcode) of applicant: MR JOHN WILSON - HAFFENDEN HIGH CHMNEYS FARM, SPLIT LANE, STELLINC MINNIS, CANTERBURY, KENT, CT4 6 BA. 3. Status of applicant (tick relevant box or boxes): l am (a)  $\square$  the owner of the land(s) described in paragraph 4. (b) making this application and the statements/declarations it contains on behalf of .....[insert name of owner] who is the owner of the land(s) described in paragraph 4 and in my capacity as [insert details] Insert description of the land(s) to which the application relates (including full address and postcode): High CHIMNEYS FARM, SPLIT LANE, (3) STELLING MINNIS, CANTERBURY, KENT, CT46BA. WATSOLCHALL FROM (2) 5. Ordnance Survey six-figure grid reference(s) of a point within the area of land(s) to which the application relates (if known): TR 154475 - Hat CHIMNEYS FARM 6. This deposit comprises the following statement(s) and/or declarations (delete Parts B, C, or D where not applicable):

#### PART B: Statement under section 31(6) of the Highways Act 1980

(delete wording in square brackets as appropriate and/or insert information as required)

[Ways shown...... [insert colouring] on the accompanying map are byways open to all traffic.]

(delete wording in square brackets as appropriate and/or insert information as required)

### PART C:

## Declaration under section 31(6) of the Highways Act 1980

..... [insert day, month, year]].

(delete wording in square brackets as appropriate and/or insert information as required)

2. On the	[insert day] day of	[insert month, year]
[l/my,		[insert name of owner's] predecessor in
title,	[inser	t name]] deposited with
	[//	nsert name] Council, being the appropriate
council, a stateme	ent accompanied by a m	ap showing
		[insert name of owner's]] property
coloured	[insert colouring	] which stated that:

council, a declaration dated ...... [insert day, month, year],

stating that no additional ways [other than those marked in the appropriate colour on the map accompanying that declaration] had been dedicated as [byways open to all traffic] [restricted byways] [bridleways] [footpaths] since the deposit of the statement referred to in paragraph 2 above.]

(delete if not applicable and delete wording in square brackets as appropriate and/or insert information as required)

(delete wording in square brackets as appropriate and/or insert information as required)

### PART D:

Statement under section 15A(1) of the Commons Act 2006

(delete wording in square brackets as appropriate and/or insert information as required)

### Additional information relevant to the application

(insert any additional information relevant to the application)

#### PART F: Statement of Truth (all applicants must complete this Part)

WARNING: If you dishonestly enter information or make a statement that you know is, or might be, untrue or misleading, and intend by doing so to make a gain for yourself or another person, or to cause loss or the risk of loss to another person, you may commit the offence of fraud under section 1 of the Fraud Act 2006, the maximum penalty for which is 10 years' imprisonment or an unlimited fine, or both.

I BELIEVE THAT THE FACTS AND MATTERS CONTAINED IN THIS FORM ARE TRUE

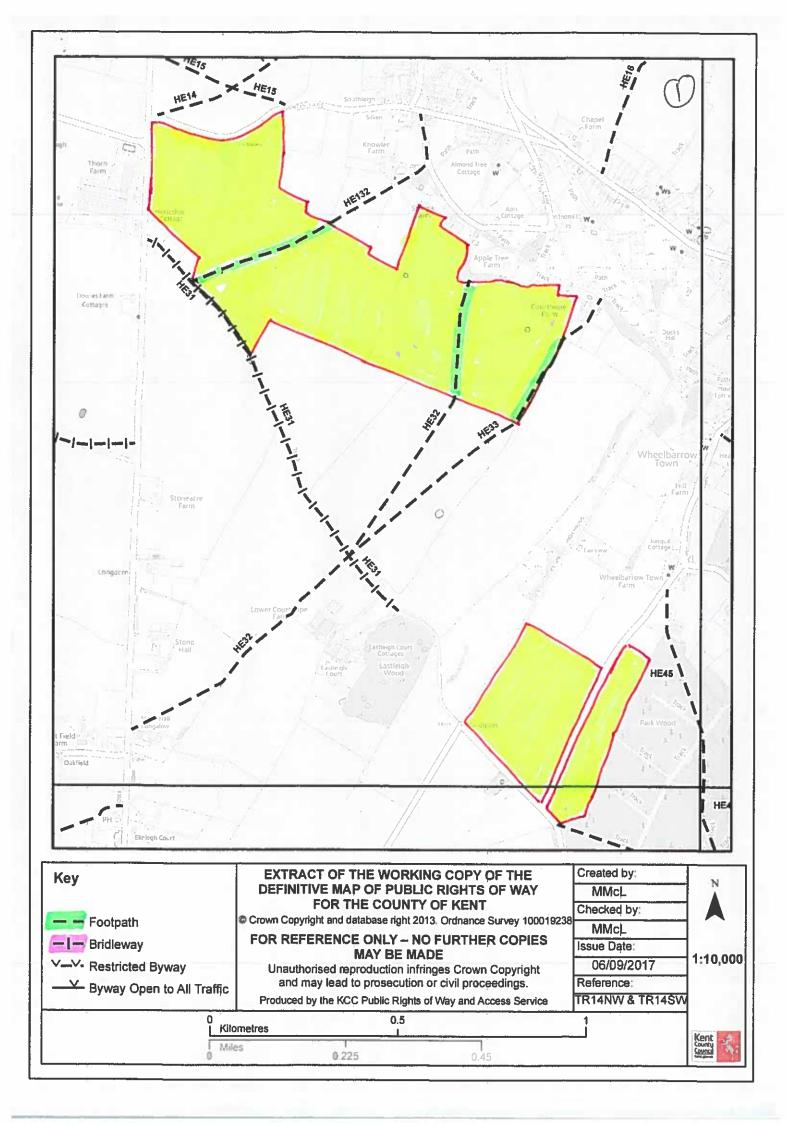
Signature (of the person making the statement of truth):

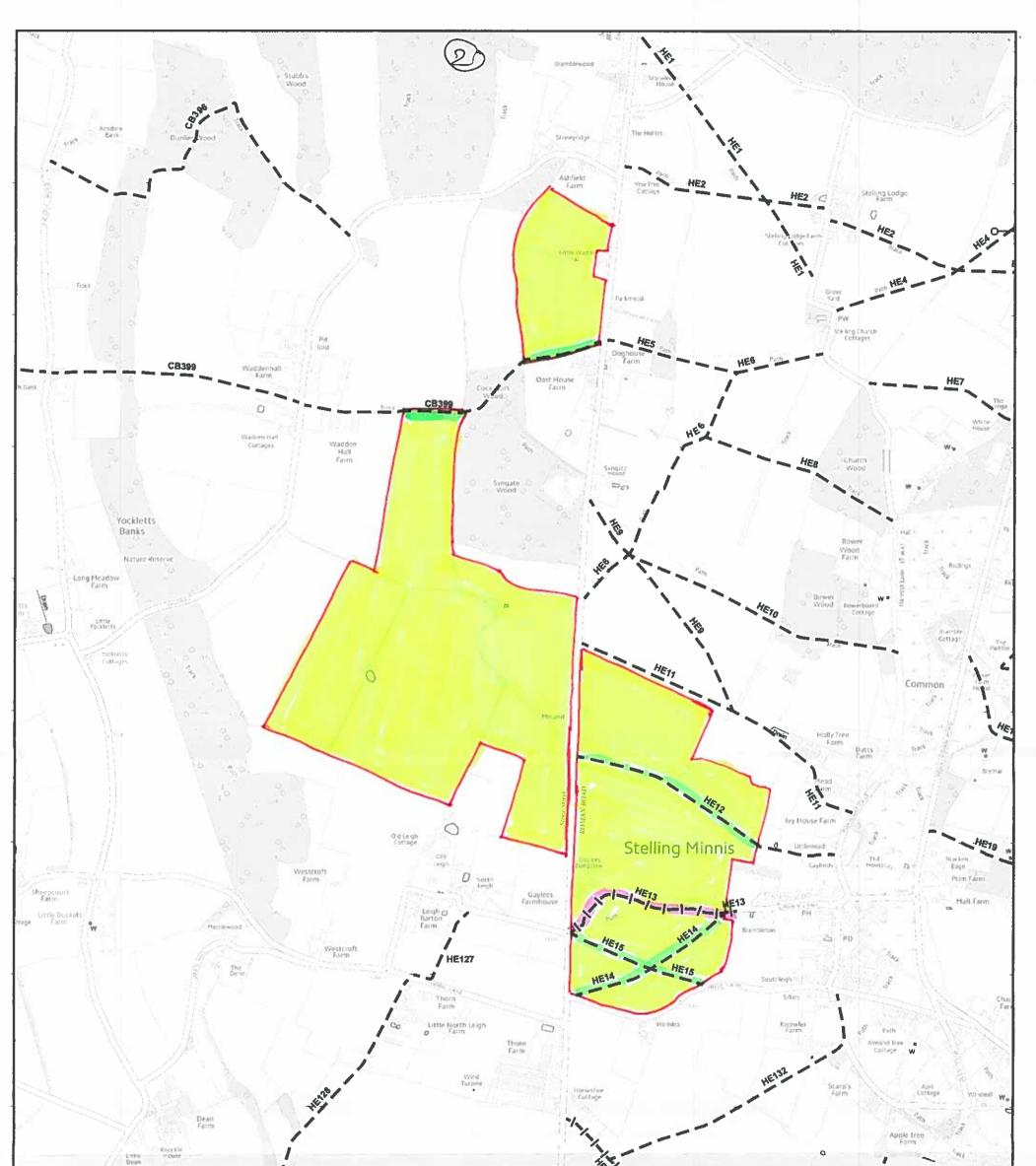
Print full name: Jon will an thank the Jon

Date:

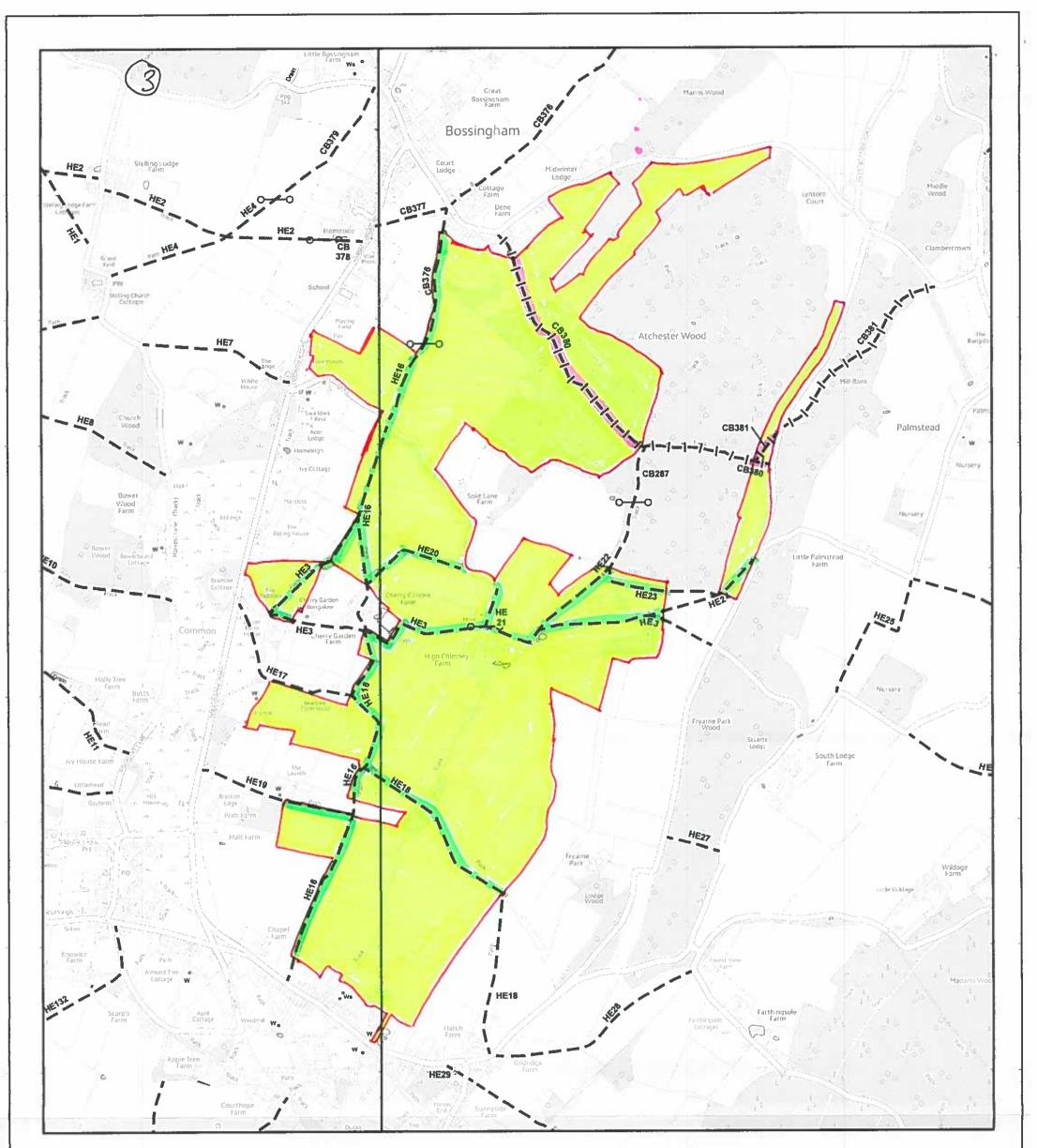
09/10/2017

You should keep a copy of the completed form





Miles	3	0.425	0.85		
٥ Kilor	netres	0.75	1.5		
	Produced by the KCC Public Rights of Way and Access S	ervice	TR14NW		
— ✓ Byway Open to All Traffic	and may lead to prosecution or civil proceedings.		Reference:	1:10,000	
►IFIN Bridleway ✓—✓— Restricted Byway		© Crown Copyright and database right 2013. Ordnance Survey 100019238 FOR REFERENCE ONLY – NO FURTHER COPIES MAY BE MADE Unauthorised reproduction infringes Crown Copyright			06/09/2017
					Issue Date:
					MMcL
Footpath		Checked by:			
		DEFINITIVE MAP OF PUBLIC RIGHTS OF WA	AY	MMcL	N
<b>KEY</b>		EXTRACT OF THE WORKING COPY OF TH		Created by:	



Kilometres	0.75 1 1 0.425 0.85	.5 J	Kent County Council
	Produced by the KCC Public Rights of Way and Access Service	Reference: TR14NW & TR14NE	_
<ul> <li>✓—✓— Restricted Byway</li> <li>—✓— Byway Open to All Traffic</li> </ul>	Unauthorised reproduction infringes Crown Copyright and may lead to prosecution or civil proceedings.	06/09/2017	1:10,000
-I-I Bridleway	FOR REFERENCE ONLY – NO FURTHER COPIES MAY BE MADE	Issue Date:	
Footpath	© Crown Copyright and database right 2013. Ordnance Survey 100019238	MMcL.	
		Checked by:	
	DEFINITIVE MAP OF PUBLIC RIGHTS OF WAY FOR THE COUNTY OF KENT	MMcL	N
KEY	EXTRACT OF THE WORKING COPY OF THE	Created by:	

### Form CA17

### Notice of landowner deposit statement under section 31(6) of the Highways Act 1980 and/or section 15A(1) of the Commons Act 2006

### The Kent County Council

An application to deposit a map and statement under section 31(6) of the Highways Act 1980 and deposit a statement under section 15A(1) of the Commons Act 2006 has been made in relation to the land described below and shown edged red on the accompanying map, reference **31/17**. Deposit applications enable a landowner to protect their land against the establishment of any/further public rights of way and/or registration of the land as a village green.

### PLEASE NOTE:

This deposit does not affect existing recorded public rights of way but may affect any unrecorded rights over the land described below. Deposits made under section 31(6) of the Highways Act 1980 may prevent deemed dedication of public rights of way over such land under section 31(1) of that Act. Deposits made under section 15A(1) of the Commons Act 2006 may affect the ability to register such land as a town or village green under section 15 of that Act. Please see guidance at:

http://www.defra.gov.uk/rural/protected/greens/ for further information.

There is no means of objection to this statement.

#### Description of the land:

Land at High Chimneys Farm, Split Lane, Stelling Minnis, Canterbury, Kent, CT4 6BA including land at Scarps Farm, Gaylees Farm and Waddenhall Farm

Name of the Parish, Ward or District in which the land is situated: Stelling Minnis, Upper Hardres, Waltham - Canterbury

The deposit was submitted by Mr John Wilson-Haffenden and was received by this authority on 12/10/2017.

The authority maintains a register of maps, statements and declarations deposited under section 31(6) of the Highways Act 1980 and section 15B of the Commons Act 2006.

This register can be accessed online at: <u>http://www.kent.gov.uk/waste-planning-and-land/public-rights-of-way/landowner-protection</u> or can be inspected free of charge at the address below at the times indicated below:

PROW & Access Service, Invicta House – County Hall, Maidstone, Kent, ME14 1XX Monday-Friday between the hours of 10.00am-4.00pm. For further information on this subject or to make an appointment to view the register in the office, please contact **Mrs Maria McLauchlan on 03000 413420**.

Signed on behalf of The Kent County Council:

Wohne

*Name and Position of Signatory*: Mike Overbeke, Head of Public Protection

Date: 2<sup>nd</sup> November 2017



This notice may be removed after 2<sup>nd</sup> January 2018